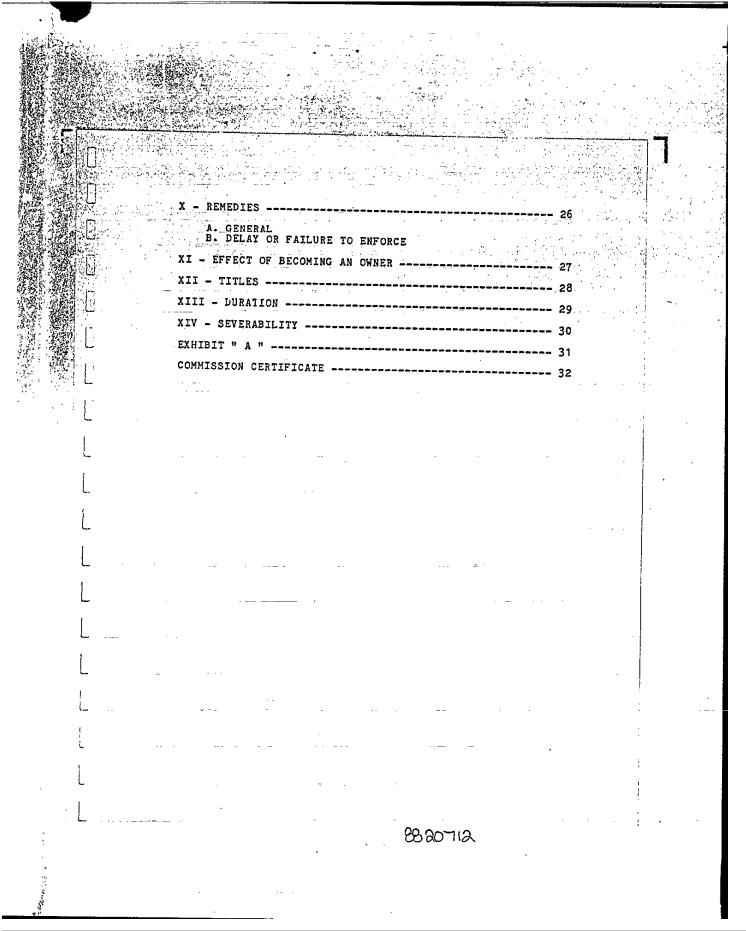
	σπττε
	SILVER
	LAKES
	This Instrument Recorded 9-21 1988 Sharon K, Cherry, Recorder, Hamilton County, IN 8820712 BECEIVED FOR STOR
777	covenants & AT3/30 O'CLOCK PM
	restrictions SEP 27 1988
30	RECORDER HAMILTON COUNTY THOLANA
	DULY ENTERED FOR TAXATION
$\sim$	Bribject to final acceptance for transfer 27 day Suptember 1988
6	Belig Pearce Author Zimitin County
	Percel /
	A Copperhead Development
S	
· · ·	
	nen en
, ,	
·•	

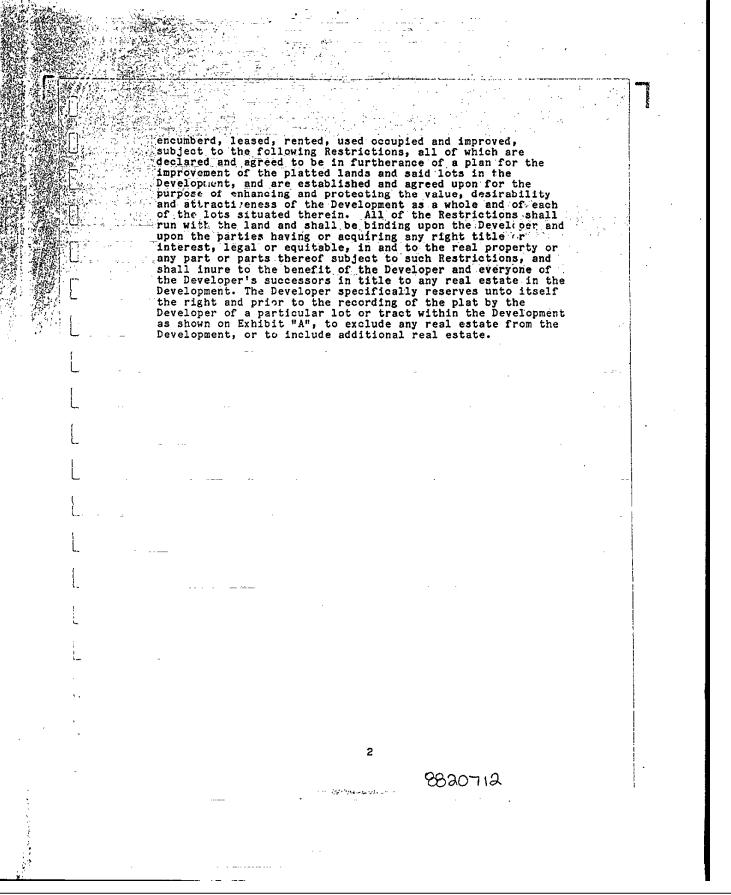
Order: 9830770 Doc: INHAMI:MPLT SILVER LAKES LTS 1 48

	د بالمحمول المرجع - ملك مستنسب		
		n (2024) - Kristin - Kristin - Stationary (2014) A My Carl Martin - Carl Mar A My Carl Martin - Carl Mar	
		TABLE OF CONTENTS :	
	Ş.		·
		n de la companya de l La companya de la comp	
	, jî î	DECLARATION OF COVENANTS AND RESTRICTIONS SILVER LAKES DEVELOPMENT	
	3 (L) 7	I - DEFINITIONS 3	
	. []	A. COMMITTEE B. ASSOCIATION	
	ſ,	C. LOT D. APPROVALS	
	1	II - CHARACTER OF THE DEVELOPMENT 4	i i T
	L	A. GENERAL	1
		B. RESIDENTIAL USE OF ACCESSORY OUTBUILDING C. OCCUPANCY	
	L	III - RESTRICTIONS CONCERNING SIZE PLACEMENT, AND 5 MAINTENANCE OF DWELLING HOUSES AND OTHER STRUCTURES	
		A. MINIMUM LIVING SPACE AREA. 1 - SINGLE STORY HOUSE 2 - MULTI LEVEL HOUSE	
		B. RESIDENTIAL SET- BACK REQUIREMENTS 1 - GENERAL 2 - FRONT SET-BACKS 3 - SIDE YARD 4 - REAR YARD	
		C. FENCES AND MAILBOXES D. USE OF LAND E. EXTERIOR CONSTRUCTION F. HEATING PLANTS G. DILIGENCE IN CONSTRUCTION H. PROHIBITION OF USED STRUCTURES I. MAINTENANCE OF LOTS AND IMPROVEMENTS J. ASSOCIATION'S RIGHT TO PERFORM CERTAIN MAINTENANCE K. YARD LIGHTS	
	) 、-	IV - PROVISIONS RESPECTING DISPOSAL 9 OF SANITARY WASTE	
		A. CONSTRUCTION OF SEWAGE LINES	
:		2820712	
;			
- - -			

. . V - GENERAL PROHIBITIONS -----10 Α. GENERAL B. SIGNS C. ANIMALS D. VEHICLE PARKING E. GARBAGE AND OTHER REFUSE F. TRASH RECEPTACLES ていたいという G. MODEL HOMES H. TEMPORARY STRUCTURES I. DITCHES AND SWALES J. UTILITY SERVICES к. WELLS AND SEPTIC TANKS SUBDIVISION OF INDIVIDUAL LOTS INGRESS AND EGRESS ON TO EAST STREET 1 L. м. VI - SILVER LAKES COMMITTEE ---------- 13 A. POWER OF COMMITTEE B. DUTIES OF COMMITTEE C. LIABILITY OF COMMITTEE D. INSPECTION VII- RULES GOVERNING BUILDING ON SEVERAL ----- 15 CONTIGUOUS LOTS HAVING ONE OWNER SILVER LAKES PROPERTY ----OWNERS' ASSOCIATION , INC VIII ------ 16 GENERAL в. PURPOSE OF ASSOCIATION PURPOSE OF ASSESSMENTS MEMBERSHIP с. D. E. TRANSFER F. VOTING G. SUSPENSION OF PRIVILEGES OF MEMBERSHIP H. PERSONAL OBLIGATIONS IX - ASSESSMENTS --------- 21 A. PURPOSE OF ASSESSMENT B. ANNUAL ASSESSMENTS C. SPECIAL ASSESSMENTS C. SPECIAL ASSESSMENTS D. NOTICE AND QUORUM E. COMMENCEMENT OF INITIAL ANNUAL ASSESSMENT F. COMMENCEMENT OF ANNUAL ASSESSMENT G. PROGF OF PAYMENT H. NONPAYMENT OF ASSESSMENTS I. RECORDING AND ENFORCEMENT OF LIENS J. SUBORDINATION OF LIEN V. LIVITATIONS ON ASSESSMENTS ONED BY DEVELOP LIMITATIONS ON ASSESSMENTS OWED BY DEVELOPER ĸ. INITIAL WORKING CAPITAL AND START-UP FUND L. 8820712 .à 1.0



۰ : مربع ب	
	DECLARATION OF COVENANTS AND RESTRICTIONS
	SILVER LAKES DEVELOPMENT
	THIS DECLARATION, made this 28 th day of June 1988, by COPPERHEAD INCORPORATED, hereinafter referred to as the "Developer" WITNESSETH:
	WHEREAS, the Developer is the owner of all of the lands contained in the legal description (Exhibit "A") attached hereto and made a part hereof, which lands will be subdivided and known as the Silver Lakes Development (hereinafter referred to as the "Development"), and subdivided portions of the Development will be more particularly described on the various sections thereof which will be recorded in the office of the recorder of Hamilton County, Indiana; and
	WHEREAS, the Developer is about to sell and convey the lots and parcels situated within the platted areas of the Development and before doing so, desires to subject and impose upon all real estate within the platted areas of the development mutual and beneficial restrictions, covenants, conditions, and charges (hereinafter referred to as the "Restrictions") under a general plan or scheme of improvement for the benefit of the subdivided lots and lands in the development and the future owners thereof.
د. :	NOW, THEREFORE, the Developer hereby declares that all of the platted lots and lands located within the development as they become platted are held and shall be held, conveyed,
	2820712
ž	
24	



I - DEFINITIONS. The following are the definitions of the terms as they are used in this Declaration. A. Committee Shall mean the Silver Lakes control Committee, composed of Shall mean the Silver Lakes control committee, composed or three(3) members appointed by the Developer who shall be subject to removal by the Developer at any time with or without cause. Any vacancies from time to time existing shall be filled by appointment of the Developer. The Developer may, at its sole option, at any time hereafter, relinquish to the Association the power to appoint and remove one or more members of the Committee i... B. Association Shall mean the Silver Lakes property owners Association, Inc., a not-for-profit corporation, the membership and power of which are more fully described in paragraph 9 of this Declaration. C. Lot Shall mean any numbered parcel of residential real estate described by one of the plats of the Development, which is recorded in the office of the Recorder of Humilton County, Indiana. D. Approvals Approvals, determinations, permissions, or consents required herein shall be deemed given if they are given in writing signed, with respect to the Developer by a partner or the Association by the president or a vice-president thereof, and with respect to the committee, by two members thereof. E. OWNER Shall mean a person, partnership, trustor corporation who has or is acquiring any right, title or interest, legal or equitable in and to a lot, but excluding those persons having interest merely as security of the performance of an obligation. 3 Baotia

This map/plat is being furnished as an aid in locating the herein described Land in relation to adjoining streets, natural boundaries and other land, and is not a survey of the land depicted. Except to the extent a policy of title insurance is expressly modified by endorsement, if any, the Company does not insure dimensions, distances, location of easements, acreage or other matters shown thereon.

18. A.

L

į

í.			·
			či i ž
		II - CHARACTER OF THE DEVELOPMENT.	
			•
		A. GENERAL :	
		Every lot in the development, unless it is otherwise designated by the developer in the plat, is a residential lot and shall be used exclusively for single-family residential purposes; provided, however, that the Developer may retain a sales office in each section of the Development until the Developer has sold all lots in such section. No structure shall be erected, placed or permitted to remain upon any of said lots except a single-family dwelling house and such outbuildings as are usually accessory to a single-family dwelling house. All tracts of land located within the Development which have not been designated by numbering as residential building lots in the recorded plats shall be used in a manner consistent with the zoning and use designated in the plan filed by the Developer. However, the Developer such designated use at any time in the future by applying to the Westfield Indiana, plan Commission and its staff for any other necessary governmental body for such reclassification, rezoning or variance of use accommodate the Developer's planned use.	
	L	B. Residential use of Accessory outbuilding :	
		No accessory cutbuildings shall be erected on any of the lots prior to the erection thereon of a single-family dwelling house, and in no event shall any such accessory outbuilding or any temporary structure which may be constructed upon a lot under these restrictions ever be used as a residence or dwelling house or place for human occupancy.	
	}	C. Occupancy :	
		Residential use of partially completed dwelling House is prohibited. No dwelling house constructed on any lot shall be occupied or used for residential purposes or human habitation until it shall have been substantially completed. The determination of whether the house shall have been substantially completed shall be made by the committee and such decision shall be binding on all parties.	
	<b>i.</b> .	882CT12	н 1 . 1
х 4		UDAU II L	1
- - -			
, 1			

Order: 9830770 Doc: INHAMI:MPLT SILVER LAKES LTS 1 48

F			. HR376
		III - RESTRICTIONS CONCERNING SIZE, PLACEMENT, AND	
		MAINTENANCE OF DWELLING HOUSES AND OTHER STRUCTURES.	
		A. Minimum living space Area.	
		(1) SINGLE STORY HOUSE:	-
		The minimum square footage area of living space for a single story house shall be eighteen hundred (1800) S.F. A two car attached garage or larger shall be required. The garage area shall not be included in the living area total square footage.	
	L	(2) MULTI-LEVEL HOUSE:	
		The minimum square footage area for a multi-level type huose shall be twenty-two hundred (2100) S.F. A two car attached garage or larger shall be required. The garage or porch area shall not be included in the living area total square footage.	
	[]	B. Residential set-back Requirement.	
		(1) GENERAL:	
		Unless otherwise provided in these Restrictions or on the recorded plat, no dwelling house or above grade structure shall be constructed or placed on any lot except as provided herein.	
		(2) FRONT SET-BACKS:	
		Unless otherwise provided in these Restrictions or on the recorded plat, all dwelling houses or above grade structures shall be constructed or placed on lots in the Development so as to comply with the set-back lines, as established in plats of the various sections of the Development.	
	· · ·	5	
	۱_	2620-12	,
4 1 1 1			
		· · · · · · · · · · · · · · · · ·	

(3) SIDE YARDS:

The side yard setback lines shall not be less than ten (10) feet from either side line on the lot.

(4) REAR YARDS:

The rear yard set-back line shall be at least thirty (30) feet from the rear lot line, but if the lot abuts on the drainage detention area or easement (as designated on the recorded plat of Silver Lakes section I), the committee may determine that the locatior of the rear set-back line adjacent to the drainage det. tion area or easement shall be otherwise.

C. FENCES AND MAILBOXES.

No fence shall be erected nearer to the front lot line than the front house line unless the same shall be a shrub, growth or hedge, not to exceed four (4) feet in height or fifteen (15) feet in length. All fences shall be no more than four (4) feet in height if the fence is within twenty (20) feet of any side or rear lot line. No fence, wall, hedge, tree or shrub planting which obstructs sight lines and elevations between three (3) and twelve (12) feet above the street shall be placed or permitted to remain on any corner lot within the triangular area formed by the street right-of-way lines and a line connecting points forty (40) feet from the intersection of said street lines or in the case of a rounded property corner, from the intersection of the street right-of-way lines extended. The same sight line limitations shall apply to any lot within ten (10) feet of the intersection of a street right-of-way line with the edge of the driveway or alley line. No driveway shall be located within seventy-five (75) feet of the intersection of two street lines. In order to preserve the natural quality and aesthetic appearances of the existing geographic areas within the Development, any mailbox must be approved by the committee as to size, location,height and composition before it may be installed

D. USE OF LAND.

The use of all lots shall be in accordance with the Town of Westrield, Indiana, comprehensive zoning Ordinance, as revised December 31,1985, and any amendments thereto.

6

### 88207112

This map/plat is being furnished as an aid in locating the herein described Land in relation to adjoining streets, natural boundaries and other land, and is not a survey of the land depicted. Except to the extent a policy of title insurance is expressly modified by endorsement, if any, the Company does not insure dimensions, distances, location of easements, acreage or other matters shown thereon.

E. EXTERIOR CONSTRUCTION.

All dwelling houses shall have brick to grade. The finished exterior of every building constructed or placed on any lot in the Development shall be of material other than tar paper, rollbrick siding, or any other similar material. No dwelling house shall have prefabricated flues that extend above the highest roof line and chimney chases shall be of masonry construction. All dwelling houses shall have a driveway and the same shall be paved with asphalt or concrete. A sidewalk no less than four (4) feet in width shall be required across that portion of a lot which is considered the frontage. Installation of the sidewalks shall be the responsibility of

F. HEATING PLANTS.

Every house in the Development must contain a total electric heating plant installed in compliance with the required codes and capable of providing adequate heat for year-round human habitation of the house.

G. DILIGENCE IN CONSTRUCTION.

Every building whose construction or placement on any lot in the Development is begun shall be completed within six (6) months after the beginning of such construction or placement. No improvement which has been partially or totally destroyed by fire or otherwise, shall be allowed to remain in such state for more then three (3) months from the time of such destruction or damage. All lot owners other than the Developer shall begin construction on a dwelling within twelve (12) months after sale of lot from Developer.

H. PROHIBITION OF USED STRUCTURES.

All structures constructed or placed on any lot in the Development shall be constructed with substantially all new materials, and no used structures shall be relocated or placed on any such lot.

I. MAINTEVANCE OF LOTS AND IMPROVEMENTS.

The owner of any lot in the Development shall at all times maintain the lot and any improvements situated thereon in such a manner as to prevent the lots or improvements from

7

8820712

becoming unsightly; and, specifically, such owner shall:

(1) Mow the lot at such time as be reasonably required in order to prevent the unsightly growth of vegetation and noxious weeds.

(2) Remove all debris or rubbish.

35

(3) Prevent the existence of any other condition that reasonably tends to detract from or diminish the aesthetic appearance of the Development.

(4) Cut down and remove dead trees.

(5) Keep the exterior of all improvements in such state of repair or maintenance as avoid their becoming unsightly.

J. ASSOCIATION'S RIGHT TO PERFORM CERTAIN MAINTENANCE.

In the event that the owner of any lot in the Development shall fail to maintain his lot and any improvements situated thereon in accordance with the provisions of these Restrictions, the association shall have the right, by and through its agents or employees or contractors, to enter upon said lot and repair, mow, clean or perform such other acts as may be reasonably necessary to make such lot and improvements situated thereon, if any conform to the requirements of these added to and become a part of the annual charge to which said lot is subject, and may be collected in any manner in which such annual charge may be collected. Neither the Association nor any of its agents, employees, or contractors shall be liable for any damage which may result from any maintenance work performed hereunder.

K. YARD LIGHTS.

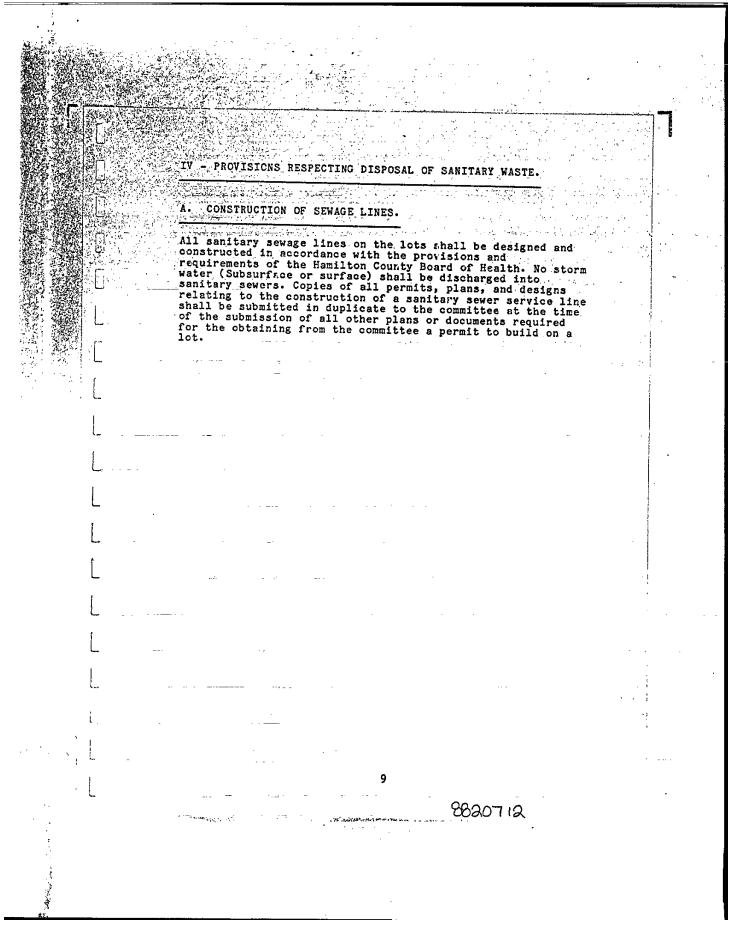
Each owner of a lot in the Development, other than the Developer, shall install a yard light at time a house is constructed upon the lot. The type of light and the location of the light on the lot must be approved by the committee. Each light must be controlled by an electric eye so that it will be lighted from dusk to dawn.

8

1.001.00

8820712

This map/plat is being furnished as an aid in locating the herein described Land in relation to adjoining streets, natural boundaries and other land, and is not a survey of the land depicted. Except to the extent a policy of title insurance is expressly modified by endorsement, if any, the Company does not insure dimensions, distances, location of easements, acreage or other matters shown thereon.



	-	
A Banket here	• .	
		V - GENERAL PROHIBITIONS.
	A A A A A A A A A A A A A A A A A A A	Marana and Angelan and Ange Angelan and Angelan and Ange
		A. IN GENERAL.
		No portour on offensive sets the
		No noxious or offensive activities shall be permitted on any lot in the Development, nor shall anything be done on any of
		said lots that shall become or be an unreasonable annoyance or nuisance to any owner of another lot in the Development.
	·	
		B. SIGNS.
		No signs or advertisements except "For sale" signs shall be
	L .	displayed on any lot or structures in the Development without the prior written approval of the committee.
	T	read and the committee.
	L	C. ANIMALS.
	**	·····
	L	No animals shall be kept or maintained on any lot in the
	j	case such household pets shall be reargapably and, in such
	L	not to become a nuisance.
	1	D. VEHICLE PARKING.
	<b>h</b> :	
		No trucks, campers, trailers, boats, or similar vehicles
	·	shall be parked on any street in the Development. No such vehicle shall be parked on a lot in view from any street in
	L	the Development for more than a 48-hour period .
	1	E. GARBAGE AND OTHER REFUSE.
	L ÷.	
	ŧ	No owner of a lot shall burn or permit the burning out of
		doors of garbage or other refuse, nor shall any such owner accumulate or permit the accumulation out of doors of such
	1	F below. All houses built in the Development shall be
	:.	equipped with a garbage disposal unit.
	í,	
	-	
;	L	10
4		8820712
2		
	-	

		•
с <u>— — — — — — — — — — — — — — — — — — —</u>		்
	J. UTILITIY SERVICES.	
	Easement for installation and maintenance of utilities and drainage facilities are reserved as shown on the recorded plat or plats. No utility services shall be installed under finished streets except by jacking, drilling, or boring.	
	K. WELLS AND SEPTIC TANKS.	
	No water wells shall be drilled on any of the lots nor shall any septic tanks be installed on any of the lots in the Development, without the approval of the committee and the Hamilton county Department of Health.	
	L. SUBDIVISION OF INDIVIDUAL LOTS.	
	No lot shall be subdivided into parcels for additional residential purposes.	
. (	M. INGRESS AND EGRESS ONTO EAST STREET.	
	No ingress or egress (pedestriph or volicular) shall be	
	permitted onto East Street from lots 11, 12, 13, 14, 15, 17, 24, 25, 37, and 38 as described on the recorded plat or plats.	
	· · · · · · · · · · · · · · · · · · ·	
;		
l	-	
	· · ·	
	12	
	8820712	•
2 7 2		

•

VI - SILVER LAKES COMMITTEE.

A. Power of committee.

(1) No dwelling, building structure or improvement of any type or kind shall be constructed or placed on any lot in the Development without the prior approval of the committee. Such approval shall be obtained only after written application has been made to the committee by the owner of the requesting authorization from the committee. Such written application shall be in the manner and form prescribed from time to time by the committee, and shall be accompanied by two (2) complete sets of plans and specification for any such proposed construction or improvement. Such plans shall include plot plans showing the location of all improvements existing upon the lot and the location of the improvement properly and clearly designated. In addition such plans and specification shall show elevation of the proposed improvements as it relates to the existing street elevation. Such plans and specification shall set forth the color and composition of all exterior materials proposed to be used and any proposed landscaping, together with any other material or information which the committee may require. All plans and drawings required to be submitted to the committee shall be drown to a scale of 1/4"=1", or to such other scales as the committee may require. There shall also be submitted, where applicable, any permits or reports required under these restrictions.

(2) POWER OF DISAPPROVAL . The committee may refuse to grant permission to construct, place or make the requested improvement, when:

(a) The plans, specifications, drawings or other material submitted are themselves inadequate or incomplete, or show the proposed improvement to be in violation of these restrictions;

(b) The design or color scheme or a proposed improvement is not in harmony with the general surroundings of the lot or with adjacent buildings or structures;

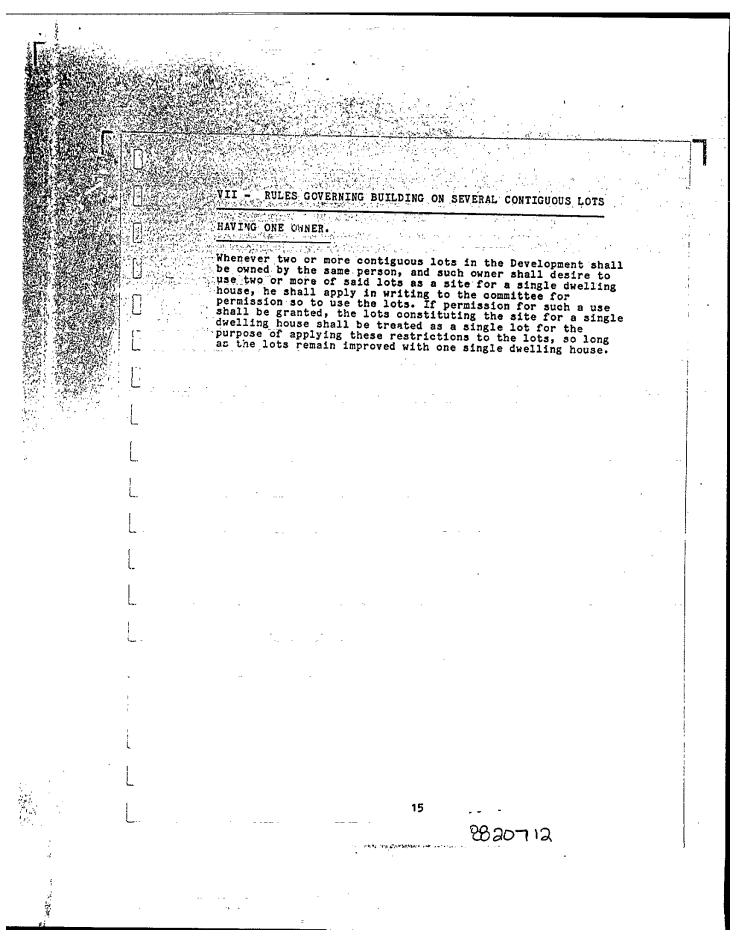
(c) The proposed improvement, or any part thereof, would in the opinion of the committee be contrary to the interests, welfare or rights of all or any parts of other owners of lots.

(3) POWER TO GRANT VARIANCES. The committee may allow reasonable variances or pojustments of these restrictions

13

0020712

	where literal application would result in unnecessary hardship, but any such variance or adjustment shall be
	granted in conformity with the general intent and purposes of these restrictions, and no variance or adjustment shall be granted which is materially detrimental or injurious to other lots in the Developement.
	B. Duties of committee.
	The committee shall approve or disapprove proposed improvements within thirty (30) days after all required information shall have been submitted to it, one copy of all submitted material shall be retained by the committee for its permanent files. All notifications to applicants shall be in writing, and in the event that such notification is one of disapproval, it shall specify the reason or reasons.
Y Y	C. Liability of committee .
. 1 . 1	Neither the committee nor any agent thereof, nor the Association, shall be responsible in any way for any defects in any plans, specifications or other materials submitted to it, nor for any defects in any work done according thereto.
L	D. Inspection.
	The committee may inspect work being performed with its permission to assure compliance with these restrictions and epplicable regulations.
[	
i	
н — — — — — — — — — — — — — — — — — — —	
Ĺ.	
·	
Ĺ.	
	14
n Faanne n H	8820712
। ज	· · · · · · · · · · · · · · · · · · ·
j.	
- E.:-	



VIII - SILVER LAKES PROPERTY OWNERS' ASSOCIATION, INC.

#### A. General.

(1) There has been or will be created, under the laws of the state of Indiana, a not-for-profit corporation to be known as the Silver Lakes property owners' Association, Inc. which is referred to as the Association."

(2) Owner of lots who are engaged in the business of constructing houses may apply to the committee for a determination that they own a lot or lots not for their own use but resale. If the committee determines that such is the purpose for which the lot or lots are held, the owner shall not become a samber of the Association and shall not be required to pay the annual charge. The determination shall terminate upon the first to occur of (a) revocation by the committee, (b) sale of the lot or (c) occupancy of a residence upon the lot.

B. Purpose of the Association.

(1) The general purpose of the Association is to care for, maintain, and provide necessary liability insurance protection of the drainage detention and easement area located on portions of lots of Silver Lakes Phase one, and Phase two of the west section and such other easement areas that the corporation may become responsible for.

(2) Additional purposes of the Association are to provide a means for the promulgation and enforcement of regulations necessary to govern the use of such parcels as may be the responsibility of the Association as well as the responsibility for enforcement of powers delegated to the Association herein or in the Articles of Incorporation.

	L	ASSOCIS	scion nerein or i	n the Articles	of incorporation.	
		· · · .				
					· · ·	
	ł			16		
•				99 - N. 19 - 19	8820712	
¥.			·. <u></u>	·	·	

This map/plat is being furnished as an aid in locating the herein described Land in relation to adjoining streets, natural boundaries and other land, and is not a survey of the land depicted. Except to the extent a policy of title insurance is expressly modified by endorsement, if any, the Company does not insure dimensions, distances, location of easements, acreage or other matters shown thereon.

C. Purpose of Assessments.

The charges or assessments levied by the Association shall be used for the purpose of promoting the health, safety and welfare of the members of the Association, and, in particular, for the care and maintenance and the provision for necessary insurance protection of the drainage detention and easement areas located in the Silver Lakes' west section and such other easement areas that the corporation may become responsible for, as well as the enforcement of the powers and responsibilities delegated to the Association herein or in the Articles of Incorporation.

D. Membership.

Every owner of a lot subject to assessment, except as herein provided to the contrary, shall be entitled and required to be a member of the Association. If title to a lot is held by more than one person, each of such persons shall be a member. An owner of more than one lot shall be entitled to, and there shall be required, one membership for each such lot. Each such membership shall be appurtenant to the lot upon which it is based and shall transfer automatically by voluntary or involuntary conveyance of the title of that lot. Except as herein otherwise expressly provided, a person or entity other than an owner or Developer may be a member of the Association, and membership in the Association may not be transferred except in connection with the transfer of title

-E. Transfer.

A membership in the Association shall not be transferred, pledged or alienated in any way, except upon the transfer of the record title of a lot and then only to such transferee, by assignment, intestate succession, testamentary disposition foreclosure of mortgage of record, or other legal process. It shall be the responsibility of each owner, upon becoming entitled to membership, to so notify the Association in writing, and until so notified, the association may continue to carry the name of the former owner as a member, in its sole discretion Any attempt to make a prohibited transfer is void and will not be reflected upon the books and records of the Association. If the owner of any lot should fail or refuse to transfer the membership registered in his name to the transferee of title of such lot, the Association shall have the right to record the transfer upon the books of the Association and issue a new membership to the transferee,

17

This map/plat is being furnished as an aid in locating the herein described Land in relation to adjoining streets, natural boundaries and other land, and is not a survey of the land depicted. Except to the extent a policy of title insurance is expressly modified by endorsement, if any, the Company does not insure dimensions, distances, location of easements, acreage or other matters shown thereon.

PB20712

and thereupon the old membership outstanding in the transferor shall be null and void as though the same had been surrendered.

F. Voting .

The Association shall have two (2) classes of voting membership as follows:

1. Class A : Class A members shall be all owners of lots, with tia exception of the Developer prior to termination of Class B membership, and shall be entitled to one (1) vote for each lot owned with respect to each matter submitted to a vote of members upon which the Class A members are entitled to vote . When more than one person hold title to any lot, all such persons shall be members . The vote for such lot shall be exercised as they among themselves determine, but in no event shall more than one vote be cast with respect to any of any meeting at which a vote is to be taken, each co-owner or other person entitled to a vote at such meeting shall file with the secretary of the Association the name of the voting unless such co-owner or other person have filed a general until rescinded.

2. Class B : Class B members shall be the Developer and all successors and assigns of Developer designated by Developer as class B members in a written notice mailed or delivered to the resident agent of the Association . Each Class B member shall be entitled, on all matters requiring a vote of the membership of the Association, to five (5) votes for each lot owned by it and identified as a lot on any recorded plat of the real estate described in Exhibit "A" which has not been conveyed by Developer to another person . The Class B membership shall cease and terminate upon the first to occur of (a) the date upon which the written resident agent of the Association; (b) one hundred twenty (120) days after seventy-five percent (75 \$) of the lots in Developer; or (c) three (3) years after the date of recording Developer.

Developer shall be entitled to one (1) class A membership for each lot of which it is the owner on or after the termination  $\oplus f$  class B membership.

18

4520712

This map/plat is being furnished as an aid in locating the herein described Land in relation to adjoining streets, natural boundaries and other land, and is not a survey of the land depicted. Except to the extent a policy of title insurance is expressly modified by endorsement, if any, the Company does not insure dimensions, distances, location of easements, acreage or other matters shown thereon.

1. M. M. C. S.

G. Suspension of privileges of Membership .


Notwith-standing any other provision contained herein, the Board of Directors of the Association shall have the right to suspend the voting rights, if any, and the right to use the facilities of the Association of any owner (i) for any period which any of the Association's charge owed by the owner remain unpaid; (ii) during the period of any continuing violation of the restrictive covenants for the Development, after the existence of the violation shall have been declared by the board of Directors of the Association; and (iii) during the period of any violation of the Articles of Incorporation, By-laws or regulations of the Association.

H. Personal obligations.

Developer, for each lot owned by it in the Development, hereby covenants and agrees, and each owner of a lot by acceptance of a deed or other conveyance therefor, whether or not it shall be so expressed therein, shall be and is deemed to covenant and agree to pay to the Association : (1) annual assessment or charge for the payment or provision of all expenses of administration of the Association and all other expenses incurred or to be incurred by the Association in connection with the performance by the Association of its duties, obligation and responsibilities under this Declaration, which expenses may include, but shall not be limited to, the expenses and costs of hazard and liability insurance and the care and maintenance of the drainage detention and easement areas for which the Association is responsible, and an adequate reserve fund for the care and maintenance of those areas and any other property that must be the Association; and (b) such asseesment to be established and collected as hereinafter provided. Any assessments authorized herein, together with interest, costs, and reasonable attorneys' fees, shall be a continuing lien from the first day of June on annual assessments against the lot assessed . such assessment shall be due and payable in advance upon the purchase of a lot in the Development; provided, however, if a lot is purchaued after the June assessment until the next June . Each assessment, together with interest, costs and reasonable attorneys fees, shall also be the personal obligation of the person who was the owner of such lot the date said assessment became due payable . said personal obligation of an owner shall not pass to his successors in title or interest unless expressly assumed by them or unless, prior to such

19

## 8820712



A. Purpose of Assessment .

IX - ASSESSMENTS :

The assessments levied by the Association shall be used to coare for and maintain, and provide liability insurance for , those drainage and detention easement areas and for payment of any other costs and expenses incurred by the Association in connection with the performance of its duties, obligations and responsibilities hereunder. An adequate reserve fund shall be maintained for working capital and for periodic

B. Annual Assessments .

Except as set forth herein, until June 1, 1989, the maximum annual assessment shall be Fifty Four and no /100\_\_\_\_\_\_ Dollars (\$ 54.00 ) per lot for each lot upon which a living unit has been constructed. payment of annual assessments shall be in advance upon conveyance of a lot to an owner.

- From and after June 1, 1989, the maximum annual sssessment may be increase each year not more than ten percent (10 \$ ) above the maximum assessments permitted for the previous year, on a cumulative basis without a vote of the membership.
- 2. From and after June 1 , 1989, the maximum annual assessment may be increased more than ten percent (10 \$ ) above the maximum assessments permitted for the previous year by a vote of two-thirds (2/3) of each class of Members who are voting in person or by proxy at a meeting called for this purpose.
- 3. The Board of Directions may establish the annual assessments at any amount not in excess of the maximum permitted hereby.

C. Special Assessments .

In addition to the annual assessments authorized above, the Association may levy , in an assessment year, a special assessment applicable to that year only for the purpose of

21

9820712

This map/plat is being furnished as an aid in locating the herein described Land in relation to adjoining streets, natural boundaries and other land, and is not a survey of the land depicted. Except to the extent a policy of title insurance is expressly modified by endorsement, if any, the Company does not insure dimensions, distances, location of easements, acreage or other matters shown thereon.

 $\underline{\gamma}$ 

defraying, in whole or in part, (1) the cost of any construction, reconstruction, repair or replacement of a detention area or easement, provided that any such assessment shall have the assent of not less than two-thirds (2/3) of the total votes of the Members who are voting in person or by proxy at a meeting duly called for this purpose.

D. Notice and quorum .

Written notice of any meeting of Members called for the purpose of taking any action authorized under section B.2. and C hereof, shall be sent to all Members not less than ten (10) days nor more than sixty (60) days in advance of the meeting . At the opening of such meeting, the presence in person or by proxy of Members entitled to cast sixty percent (60 %) of the total votes of the membership shall constitute a quorum. If the required is not present, another meeting may be called subject to the same notice requirement, and the required quorum at any subsequent meeting shall be one-half (1/2) of the required quorum at the preceding meeting . No such subsequently meeting shall be hold more than sixty (60) days following the preceding meeting.

E. Commencement of Initial Annual Assessment.

The annual assessment provided for herein shall commence as to all lots subject to this Declaration on the first day of the month following the month of recording of the instrument by which such lots became a part of the Development. The first annual assessment shall be adjusted according to the number of months remaining in the calendar year for which such assessment is imposed.

F. Commencement of Annual Assessment .

By March 1 of each year the Board shall fix the amount of annual assessment against each lot for the following calender year and shall send written notice thereof to each owner. The due date for payment of the annual assessment shall be June 1. At the time the Board fixes the amount of the annual assessment it shall adopt a budget for the following calendar year and cause a copy of such budget in reasonable detail to be each owner.

22

8620712

This map/plat is being furnished as an aid in locating the herein described Land in relation to adjoining streets, natural boundaries and other land, and is not a survey of the land depicted. Except to the extent a policy of title insurance is expressly modified by endorsement, if any, the Company does not insure dimensions, distances, location of easements, acreage or other matters shown thereon.

""

G. Proof of payment .

Upon written demand of an owner or mortgagee, at any time and for a reasonable charge , the Association shall furnish a written certificate signed by an officer of the Association setting forth whether there are any then unpaid annual or special assessments levied against such owner's or mortgagee's lot . such certificate shallbe conclusive evidence of payment of any annual or special assessment not stated therein as unpaid .

H. Nonpayment of Assessments .

Any assessment which are not paid when due shall be deemed delinquent . if an assessment is not paid within thirty (30) days after the delinquency date, it shall bear interest from the delinquency date at the rate of twelve percent (12 \$) per annum and shall become a continuing lien in favor of the Association on the lot against which assessed and the improvements thereon and the Association may bring an action at law or in equity against the person personally obligated to pay the same, including interests, costs and reasonable attorneys' fees for any such action, which shall be added to the amount of such assessment and included in any judgment rendered in such action, and the Association may also enforce and foreclose any lien it has or which may exist for its benefit.

I. Recording and Enforcement of liens .

To evidence a lien for sums assessed pursuant to this article, the Association may prepare a written notice of lien setting forth the amount of the assessment, the date due, the amount remaining unpaid, the name of the owner of the lot , the name of the person personally obligated to pay the same and a description of the lot. such a notice shall be signed by an officer of the Association and it or a notice of lien or adverse claim thereof may be recorded in the office of the Recorder of Hamilton County, Indiana. No notice of lien shall be recorded until there is a delinquency in payment of the assessment for thirty (30) days. upon such a delinquency for thirty (30) days , the Association shall proceed promptly to enforce the lien or , in its discretion , to sue the person personally liable to pay the lien for the delinquency. such lien shall be enforced by action in the foreclosed in Indiana . In any such foreclosure , the Ferson personally colligation to pay the lien shall be required to pay all costs

23

8820712

This map/plat is being furnished as an aid in locating the herein described Land in relation to adjoining streets, natural boundaries and other land, and is not a survey of the land depicted. Except to the extent a policy of title insurance is expressly modified by endorsement, if any, the Company does not insure dimensions, distances, location of easements, acreage or other matters shown thereon.

1.1

2

of foreclosure including reasonable attorneys' fees . All such costs and expenses shall be secured

by the lien being foreclosed . the person personally obligated to pay the lien shall also be required to pay to the Association any assessments against the lot which shall become due during the period of foreclosure . The Association shall have the right and power to bid at the foreclosure sale or other legal sale and to acquire , hold , convey , lease , rent , encumber , use and otherwise deal with the foreclosed interest in the lot as the owner thereof .

The Association shall, upon written request, report to any mortgagee of a lot any assessments remaining unpaid for longer than thirty (30) days after the same shall have become due, provided, however: that such mortgagee first shall have furnished to the association and written notice of the mortgage under which it claims and its notice address.

J. Subordination of lien .

- - -

The lien of the assessments provided for herein shall be subordinate to the lien of any first mortgage ("First Mortgage") and to tax liens for special assessments in favor of any taxing and assessing unit of government . sale or transfer of any lot shall not affect the assessment lien . However , the sale or transfer of any lot pursuant to mortgage foreclosure or remedies provided in a first mortgage , or any proceeding in lieu thereof , shall extinguish the lien of such assessments as to charges which were payable prior to such sale or transfer . No such sale or transfer shall relieve a lot from liability for any assessments thereafter becoming payable or from the lien thereof or shall relieve the person personally obligated to pay the same from personal liability for assessments payable prior to such sale or transfer or acquisition . Any delinquent assessments the lien for which is extinguished by reason of this provision may be reallocated and assessed to all lot as a common

K. Limitations on Ass ssments Owed by Developer .

Notwithstanding anything to the contrary contained herein , Developer shall be obligated to pay , as any and lots owned by it from time to time , only ten percent (10 ) of the assessments (whether regular annual assessments or special assessments ) payable hereunder by cwners (other than

24

## 8820712

This map/plat is being furnished as an aid in locating the herein described Land in relation to adjoining streets, natural boundaries and other land, and is not a survey of the land depicted. Except to the extent a policy of title insurance is expressly modified by endorsement, if any, the Company does not insure dimensions, distances, location of easements, acreage or other matters shown thereon.

Developer) of lots , and all such lots owned by Developer shall be subject to a lien hereunder only for amounts determined under this section K. L. Initial Working Capital and Start-up Fund . At the closing of the initial sale of each lot by Developer to so owner other than Developer (or an Owner other than the developer and the the Association as a working capital fund and start-up fund for the initial year fing capital fund and start-up fund for the initial year for generation of the Association , to enable the Association to have eash available to meet unforeseen expenditures , or to acquire additional equipment or service demed necessary or desirable by the board . Developer anall pay the the Association the required contribution to the Association's working capital fund and start-up fund for all of such loveloper shall then be entitled to 'scover directly from the same to Developer for beveloper's own account in lieu of making payment thereof to the Association.

25

20712

X - REMEDIES.

A. In General.

The Association or any part to whose benefit these Restrictions inure, including the Developer, may proceed at law or in equity to prevent the occurrence or continuation of any violation of these Restrictions, but neither the Developer nor the Association shall be liable for damages of any kind to any person for failling either to abide by, enforce or carry out any of these Restrictions.

B. Delay or Failure to Enforce.

No delay or failure on the part of any aggrieved party to invoke any available remedy with respect to violation of any one or more of these restrictions shall be held to be a waiver by that party (or an estoppel of that party to assert ) any right available to him upon the occurrence, recurrence or continuation of such violations of these Restrictions .

26

# 820712

This map/plat is being furnished as an aid in locating the herein described Land in relation to adjoining streets, natural boundaries and other land, and is not a survey of the land depicted. Except to the extent a policy of title insurance is expressly modified by endorsement, if any, the Company does not insure dimensions, distances, location of easements, acreage or other matters shown thereon.

ŧ,

ί,

ί.

XI - EFFECT OF BECOMING AN OWNER .

The Owner of any lot subject to these Restrictions, by acceptance of a deed conveying title thereto, or execution of a contract for the purchase thereof from the Developer or a subsequent owner of such lot, shall accept such deed and execute such contract subject to each and every Restriction and agreement herein contained. By acceptance of such deed power of the Developer and of the Association with respect to these Restrictions, and also, for themselves, their heirs, personal representative, successors and assigns, such Owners the Association and to and with the Owner and subsequent owners of each of the lots affected by these Restrictions to keep, observe, comply with and perform such Restrictions

This map/plat is being furnished as an aid in locating the herein described Land in relation to adjoining streets, natural boundaries and other land, and is not a survey of the land depicted. Except to the extent a policy of title insurance is expressly modified by endorsement, if any, the Company does not insure dimensions, distances, location of easements, acreage or other matters shown thereon.

27

8820712

l

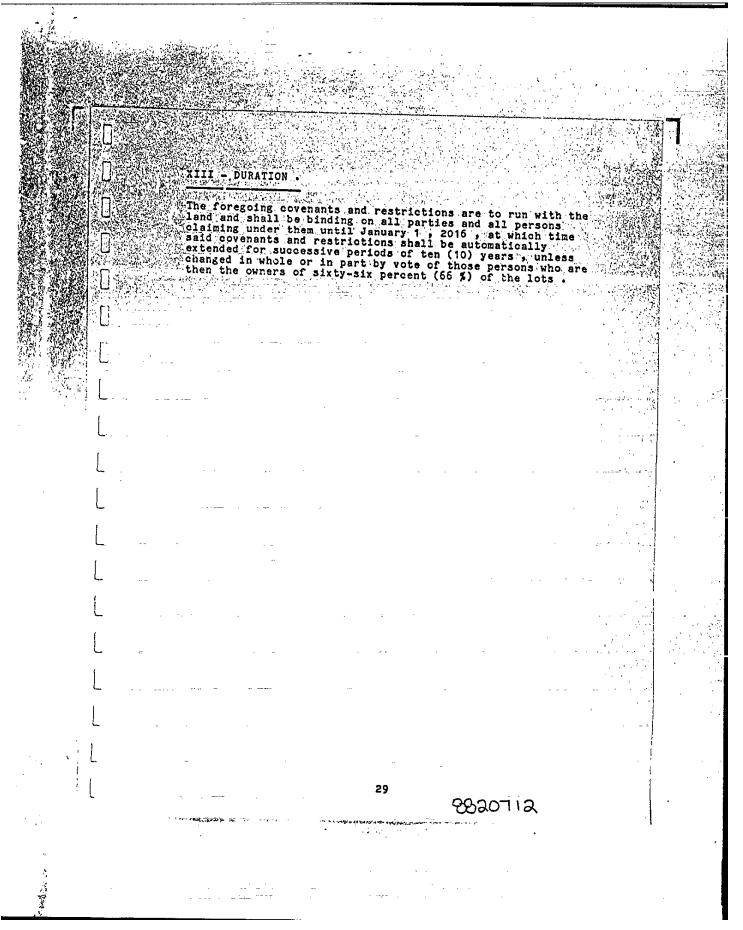
XII - TITLES.

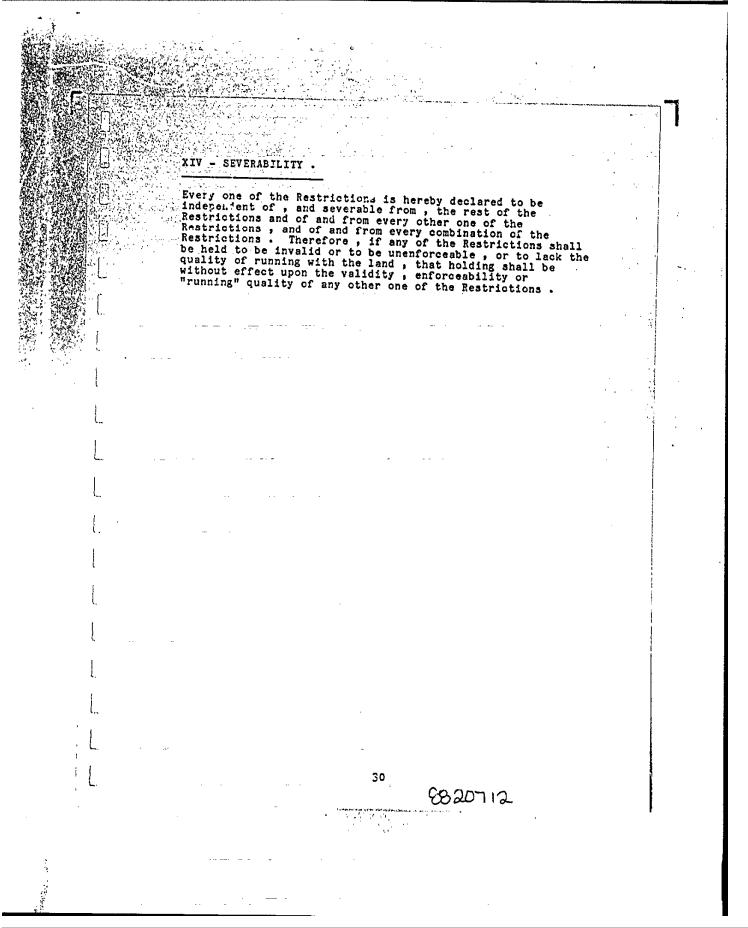
The underlined titles preceding the various paragraphs and subparagraphs of the Restrictions are for convenience of reference only, and none of them shall be used as an aid to the construction of any provision of the Restrictions. Wherever and whenever applicable, the singular form of any word shall be taken to mean or apply to the plural, and the feminine or to the neuter.

This map/plat is being furnished as an aid in locating the herein described Land in relation to adjoining streets, natural boundaries and other land, and is not a survey of the land depicted. Except to the extent a policy of title insurance is expressly modified by endorsement, if any, the Company does not insure dimensions, distances, location of easements, acreage or other matters shown thereon.

28

8820712





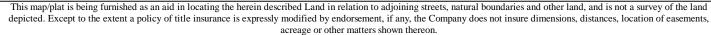


EXHIBIT "A"

PART OF THE SOUTHWEST QUARTER OF SECTION 31, TOWNSHIP 19 NORTH, RANGE 4 EAST, IN HAMILTON COUNTY, INDIANA BEING MORE PARTICULARLY DESCRIBED AS FOLLOWS:

BEGINNING AT THE 5/8" REBAR MARKING THE NORTHWEST CORNER OF THE EAST HALF OF SAID SOUTHWEST QUARTER SECTION; THENCE SOUTH 00 DEGREES 21 MINUTES 04 SECONDS WEST (ASSUMED BEARING) ALONG THE WEST LINE OF SAID HALF-QUARTER SECTION A DISTANCE OF 1503.70 FEET; THENCE NORTH 90 DEGREES 00 MINUTES 00 SECONDS EAST A DISTANCE OF 880.01 FEET; THENCE NORTH 00 DEGREES 00 MINUTES 00 SECONDS EAST A DISTANCE OF 150.00 FEET; THENCF NORTH 90 DEGREES 00 MINUTES 00 SECONDS EAST A DISTANCE OF 96.46 FEET; THENCE NORTH 00 DEGREES 00 MINUTES 00 SECONDS EAST A DISTANCE OF 190.93 FEET; THENCE NORTH 05 DEGREES 38 MINUTES 33 SECONDS WEST A DISTANCE OF 142.79 FEET; THENCE NORTH 84 DEGREES 21 MINUTES 27 SECONDS EAST A DISTANCE OF 21.76 FEET; THENCE NORTH 05 DEGREES 38 MINUTES 33 SECONDS WEST A DISTANCE OF 175.68 FEET; THENCE SOUTH 90 DEGREES 00 MINUTES 00 SECONDS WEST A DISTANCE OF 167.64 FEET; THENCE NORTH 00 DEGREES 00 MINUTES 00 SECONDS EAST A DISTANCE OF 20.00 FEET; THENCE SOUTH 90 DEGREES 00 MINUTES 20 SECONDS WEST A DISTANCE OF 459.59 FEET; OF 167.64 FEET; THENCE NORTH 00 DEGREES 00 MINUTES 00 SECONDS EAST A DISTANCE OF 20.00 FEET; THENCE SOUTH 90 DEGREES 00 MINUTES 00 SECONDS WEST A DISTANCE OF 459.59 FEET; OF 103.03 FEET; THENCE NORTH 00 DEGREES 00 MINUTES 00 SECONDS EAST A DISTANCE OF 144.53 FEET; THENCE NORTH 90 DEGREES 00 MINUTES 00 SECONDS WEST A DISTANCE OF 459.59 FEET; THENCE NORTH 76 DEGREES 03 MINUTES 57 SECONDS EAST A DIST. NCE OF 103.03 FEET; THENCE NORTH 00 DEGREES 00 MINUTES 00 SECONDS EAST A DISTANCE OF 144.53 FEET; THENCE NORTH 90 DEGREES 00 MINUTES 00 SECONDS EAST A DISTANCE OF 25.26 FEET; THENCE NORTH 00 DEGREES 38 MINUTES 50 SECONDS EAST A DISTANCE OF 200.35 FEET TO THE NORTH LINE OF SAID SOUTHWES 70 SEAST A DISTANCE OF 200.35 FEET TO THE NORTH LINE OF SAID SOUTHWEST ALONG THE SAID NORTH LINE A DISTANCE OF 574.44 FEET TO THE BEGINNING POINT, CONTAINING 23.934 ACRES, MORE OR LESS.

THIS SUBDIVISION CONSISTS OF 48 LOTS, 1 THROUGH 48 TOGETHER WITH STREETS AND EASEMENTS AS SHOWN HEREON.

THE SIZE OF LOTS AND WIDTHS OF STREETS AND EASEMENTS ARE SHOWN IN FIGURES

8820712

This map/plat is being furnished as an aid in locating the herein described Land in relation to adjoining streets, natural boundaries and other land, and is not a survey of the land depicted. Except to the extent a policy of title insurance is expressly modified by endorsement, if any, the Company does not insure dimensions, distances, location of easements, acreage or other matters shown thereon.

ie stat

1

D

L \*\*\*\*

ì

1\_

N-112

.

.

THIS SUBDIVISION SHALL BE KNOWN AND DESIGNATED AS SILVER LAKES, SECTION 1, A SUBDIVISION IN HAMILTON COUNTY, INDIANA. ALL STREETS SHOWN AND NOT HEREFORE DEDICATED, ARE HEREBY DEDICATED TO THE PUBLIC. SONNY EMERICH, TRUSTEE OF RAYMOND EMERICH, TRUSTEE OF RAYMOND EMERICH, TRUSTEE OF RAYMOND EMERICH, TRUST OWNER/DEVELOPER - RAYMOND EMERICH TRUST P.O. BOX 209 WESTFIELD, IN. 46074 WITNESS OUR HANDS AND SEAL THIS 22_TH DAY OF SEPTEMBER, 1988 STATE OF INDIANA) COUNTY OF HAMILTON) DINS INSTRUMENT RECORDER G. 200 STATE, PERSONALLY APPEARED SONNY EMERICH, TRUSTEE OF RAYMOND EMERICH TRUST, WHO ACKNOWLEDGED THE EXECUTIONOF THE FORGOING INSTRUMENT AS HIS VOLUNTARY ACT AND DEED, FOR THE PURPOSES HEREIN EXPRESSED. WITNESS MY HAND AND SEAL THIS 22_TH DAY OF SEPTEMBER, 1988. MY COMMISSION EXPIRES (0-2-9) NOTARU PUBLIC MAND AND SEAL THIS 22_TH DAY OF SEPTEMBER, 1988. MY COMMISSION EXPIRES (0-2-9) NOTARU PUBLIC MAND AND SEAL THIS 22_TH DAY OF SEPTEMBER, 1988. MY COMMISSION EXPIRES (0-2-9) NOTARU PUBLIC MAND AND SEAL THIS 22_TH DAY OF SEPTEMBER, 1988. MY COMMISSION EXPIRES (0-2-9) NOTARU PUBLIC MAND AND SEAL THIS 22 TH DAY OF SEPTEMBER, 1988. MY COMMISSION EXPIRES (0-2-9) NOTARU PUBLIC MAND AND SEAL THIS 22 TH DAY OF SEPTEMBER, 1988. MY COMMISSION EXPIRES (0-2-9)	
PROTECTIVE COVENANTS, CONDITIONS, AND RESTRICTIONS EFFECTING THE USE AND ENJOYMENT OF THE PROPERTY ARE CONTAINED IN THIS DOCUMENT ENTITELED SILVER LAKES RESTRICTIVE COVENEANTS AND RECORDED AS INSTRUMENT NO. IN THE OFFICE OF THE RECORDER OF HAMILTON COUNTY, INDIANA. THIS INSTRUMENT TREPARED BY RAYMOND EMERICA TRUST, SONNY EMERICA, TRUSTES. AO. GOX 201 WESTFIELD, M. \$4074 32 SEQUTI2	

#### 8915193

#### TRUSTEE'S DEED

THIS INDENTURE WITNESSETH, that SONNY R. EMERICH, TRUSTEE OF THE RAYMOND C. EMERICH TRUST, ("Grantor"), CONVEYS AND WARRANTS to SONNY R. EMERICH, County of Hamilton, in the State of Indiana, for the sum of One Dollar and Other Valuable Consideration, the receipt of which is hereby acknowledged, the following described real estate in Hamilton County, in the Beginning at the Northwest corner of the East Half of the Southwest Quarter of Section 31, Township 19 North, Range 4 East, and run thence East 160 rods and 7 links; thence South 34.4 rods; thence West 50 rods; thence South 3 rods and 16 links; thence West 110 rods and 7 links; thence North to the place of beginning, containing 57 acres, more or less. . . ... ALSO: The Northeast Quarter of the Southeast Quarter in Section 31, Township 19 Morth, Range 4 East, containing 40 acres, more or less. ALSO: ALSO: Begin at a point on the Section line 344 feet North of the Northeast corner of the Southwest Quarter of the Southeast Quarter of Section 31, Township 19 North, Range 4 East; run thence West 250 feet; thence Northwesterly 590 feet to intersection of a line 25.6 rods North and parallel with the Section line running East and West parallel with North line of said Southwest Quarter of Southeast Quarter; thence East or said East and West line 825 feet to East Southeast Quarter; thence East on said East and West line 825 feet to East line of said Quarter; thence South on East line of said Quarter 78.4 feet to the place of beginning. Containing .96 of an acre, more or less. ALSO: Begin 264 feet East and 1190.44 feet North of the Southeast corner of the Southwest Quarter of Section 31, Township 19 North, Range 4 East and run thence North 547.3 feet; West 1582.5 feet; South 547.3 feet; East 1582.5 feet to the place of beginning. Containing 19.9 acres, more or ress. EXCEPT: Lots 1, 5, 8, 15 and 16 in Silver Lakes Subdivision, an addition in westfield, Hamilton County, Indiana, recorded as Instrument Number 820711 in Plat Book 16, pages 60A-61 in the Office of the Recorder of Hamilton County, IN WITNESS WHEREOF, Grantor has caused this deed to be executed this 2nd day of June, 1989. 505 W. Hoover sonny Westfield, IN 46074 STATE OF INDIANA This Instrument ID forder? 2-27 (95) SS: COUNTY OF HAMILTON Sharon K. Gherry, Reporter, Bushlips Lan. + 18 Before me, the undersigned, a Notary Public in and for said County and State, personally appeared before me Sonny R. Emerich, Trustee, who acknowledged the execution of the foregoing Trustee's deed to be his voluntary act and deed. WITNESS, my hand and Notarial seal, /this 2nd day,of June, 1989. 5. Church Manson E. Church, Notary Publ Resident of Hamilton County SSION EXPIRES: 2 35 PH . ŝ ument prepared by: Manson E. Church, Attorney 8 nea for transfer <u>89</u> ۰ŋ Parcel 7 

This map/plat is being furnished as an aid in locating the herein described Land in relation to adjoining streets, natural boundaries and other land, and is not a survey of the land depicted. Except to the extent a policy of title insurance is expressly modified by endorsement, if any, the Company does not insure dimensions, distances, location of easements, acreage or other matters shown thereon.

		······	<u> </u>	Lots 1-48	194 31	
Film #	Instrument #	Instrument	REFERE Recording	NCE SHEET SILVER LAKES		
#88	-20711	Plat	9-27-88	Plat Book 16 Page 60A≂61		
•				CONTROL CARDS HAVE BEEN MADE FOR		
				EACH OF THE LQTS.		
	RS 12-63—5M		· · .			

This map/plat is being furnished as an aid in locating the herein described Land in relation to adjoining streets, natural boundaries and other land, and is not a survey of the land depicted. Except to the extent a policy of title insurance is expressly modified by endorsement, if any, the Company does not insure dimensions, distances, location of easements, acreage or other matters shown thereon.

SEE JACKET FOR 110, \_\_\_\_ 9429 3106 0189 6222 1 1 ı. 1

This map/plat is being furnished as an aid in locating the herein described Land in relation to adjoining streets, natural boundaries and other land, and is not a survey of the land depicted. Except to the extent a policy of title insurance is expressly modified by endorsement, if any, the Company does not insure dimensions, distances, location of easements, acreage or other matters shown thereon.

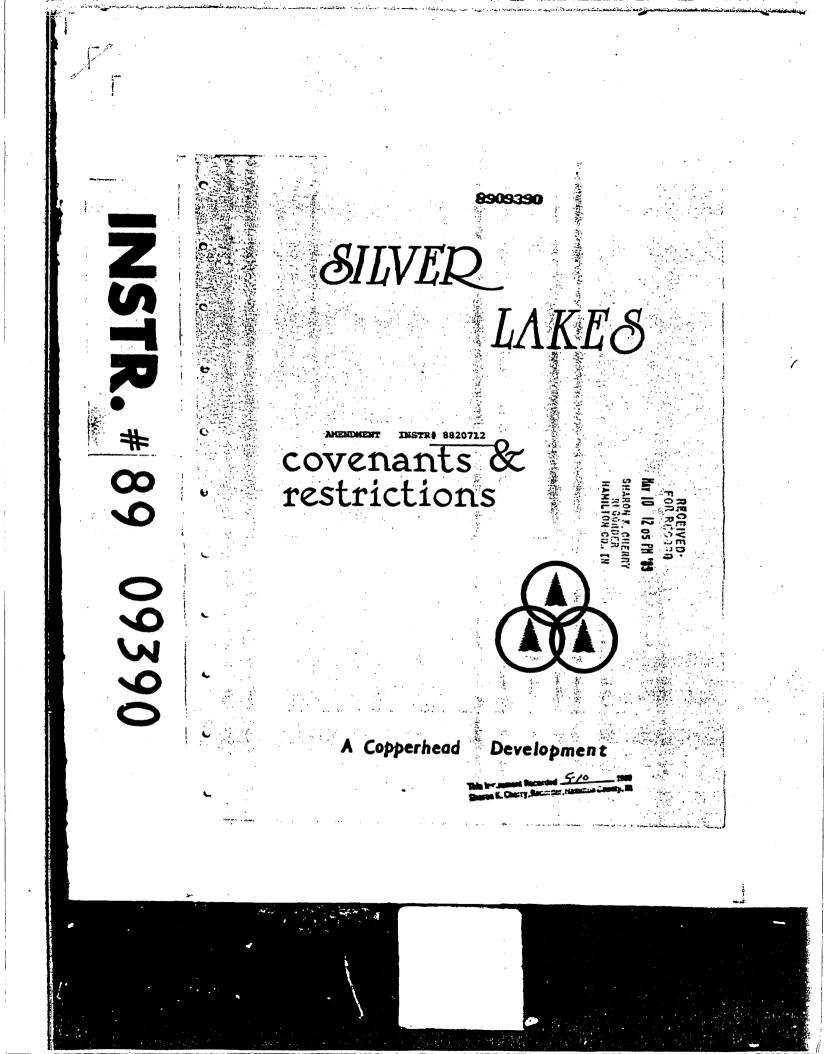


TABLE OF CONTENTS :

0

0

c,

0

C

C

1

# DECLARATION OF COVENANTS AND RESTRICTIONS SILVER LAKES DEVELOPMENT

I - DEFINITIONS .....

- A. COMMITTEE
- ASSOCIATION LOT 3. C.
- APPROVALS ð.,
- E. OWNER

II - CHARACTER OF THE DEVELOPMENT ...

# A. GENERAL B. RESIDENTIAL USE OF ACCESSORY OUTBUILDING C. OCCUPANCE

# III - RESTRICTIONS CONCERNING SIZE PLACEMENT, AND ..... MAINTENANCE OF DWELLING HOUSES AND OTHER STRUCTURES

3.1.1.5 \$

A. MINIMUM LIVING SPACE AREA 1 - SINGLE STORY HOUSE 2 - MULTI LEVEL HOUSE

# B. RESIDENTIAL SET- BACK REQUIREMENTS

- GENERAL 1
- 2 FRONT SET-BACKS 3 SIDE YARD 4 REAR YARD

- C. FENCES AND MAILBOXES D.
- USE OF LAND EXTERIOR CONSTRUCTION HEATING PLANTS
- E. F.
- G. DILIGENCE IN CONSTRUCTION
- 4. PROMINITION OF USED STRUCTURES E. MAINTERANCE OF LOTS AND INPROVEMENTS
- J. ASSOCIATION'S RIGHT TO HAINTENANCE
- K. YARD LIGHTS

IV - PROVISIONS FOR DISPOSAL OF SANITARY WASTE

A. CONSTRUCTION OF SEMAGE LINES

# 8909390

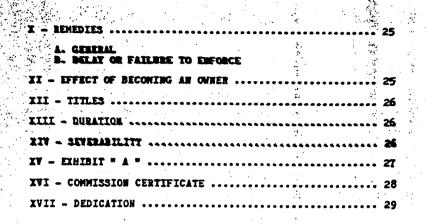
ι.

V - GENERAL PROHIBITIONS	-	
A. GENERAL O B. SIGNS		
C. ANIMALS D. VEHICLE PARKING		
E. GARBAGE AND OTHER REFUSE F. TRASH RECEPTACLES G. MODEL HOMES		
C B. TEMPORARY STRUCTURES		
J. UTILITI SERVICES K. WELLS AND SEFTIC TANKS L. SUBDIVISION OF INDIVIDUAL LOTS		
M. INGRESS AND ECRESS ON TO EAST STREET		
VI - SILVER LAKES COMMITTEE	2	
B. DUTIES OF COMMITTEE C. LIABILITY OF COMMITTEE C. D. INSPECTION		
VII- BULES COVERING BUILDING ON SEVERAL	•	
CONTIGUOUS LOTS HAVING ONE OWNER VIII - SILVER LAKES PROPERTY	5	
C OWNERS' ASSOCIATION , INC A. GENERAL		
B. PURPOSE OF ASSOCIATION C. PURPOSE OF ASSESSMENTS		
D. NEMBERSHIP E. TRANSFER F. YOTING		
G. SUSPENSION OF PRIVILEGES OF MEMBERSHIP N. PERSONAL OBLIGATIONS		
DX - ASSESSMENTS		
A. PURPOSE OF ASSESSMENT B. ANNUAL ASSESSMENTS C. SPECIAL ASSESSMENTS		
D NATTOR AND ANADAM	"	
5. ROTACE ACREMIC GOURDA E. COMMENCEMENT OF INITIAL ANNUAL ASSESSMENT F. COMMENCEMENT OF ANNUAL ASSESSMENT G. PROOF OF PAYMENT H. NONPATHENT OF ASSESSMENTS I. RECORDING AND ENFORCEMENT OF LIENS J. SUBORDINATION OF LIEN LINITANY ON ASSESSMENTS OUR DEVICEMENT	en e	
A. DINITITIONS ON ASSESSMENTS UNED BI DEAFFOLIER		
L. INITIAL WORKING CAPITAL AND START-UP FUND		
8909390		
	in the statement and suggest the state	

などため

r ai di

3.24



8909390



æ

0

0

C



INERCOMENT TO THE DECLARATION OF COVERANTS AND RESTRICTIONS FOR SILVER LAKES

 $\mathbf{c}$ 

0

1 

1

103

c

6

. .

WHEREAS the declaration of Covetants and Restrictions for Silver Lakes was recorded on September 27 , 1988 as Instrument No. 85-20719 in the office of the Recorder of Hamilton County, Indiana; and

WHEREAS the following entities and individuals should have been included as declarants in said Declaration because of their respective property rights and interests in real estate called " Silver Lakes ", the legal description of which is attached hereto as " Exhibit A ":

- A. Copperhead Corporation was the " Declarant " in said Declaration, and is a Declarant in this Amended Declaration, with rights as contract Purchaser of Silver Lakes real estate.
- B. Sonny R. Emerich, as trustee of the laymond C. Emerich Revocable Trust is Declarant in this Amended Declaration.
  C. Sonny R. Emerich, as Personal Representative of the Estate of Raymond C. Emerich, deceased, is a Declarant in this Amended Declaration.
- D. Sunny R. Emerich, as Contract Seller of the real estate described in attached " Exhibit A " is a Declarant in this Amended Declaration.

NOW, THEREFORE, Copperhead Corporation in its corporate capacity and with rights as Contract Purchaser, acting as the developer, and Sonny R. Emerich, as Trustee of the Raymond C. Emerich Revocable Trust, and as a Personal Representative of the Estate of Raymond C. Emerich, and as an individual with rights as Contract Seller hereby declare that all of the platted lots and lands located within the development as they become platted are held and shall be held, conveyed, encumberd, leased, rented, used occupied and improved, subject to the following Restrictions, all of which are declared and agreed to be in furtherance of a plan for the improvement of the platted lands and said lots in the Development, and are established and agreed upon for the purpose of embascing and protecting the value, desirability and attractiveness of the Development as a whole and of each of the lots situated therein. All of the Restrictions shall run with the land and shall be binding upon the Developer and run with the land and shall be binding upon the Developer and upon the parties having or acquiring any right tills or interest. legal or equitable, in and to the scal property or any part or parts thereof subject to such destrictions, and shall inure to the benefit of the Developer and everyone of the Developer's successors in title to any real estate in the Development. The Developer specifically reserves unto itself the right and prior to the recording of the plat by the Developer of a particular lot or tract within the Development; as about on Exhibit "A", to exclude any real estate from the Development, or to include additional real estate.

840939

.

4. No. 1

14. Sec. 1. Se

i. J

Ż. ÷,

.

# I - DEFINITIONS :

. . .

The following are the definitions of the terms as they are used in this Declaration.

ぞう

and with a low

A. Committee

c

Q

 $(\mathbf{x}_{i})$ 

C

5

.

and and a second

Shall mean the Silver Lakes control Committee, composed of three(3) members appointed by the Developer who shall be subject to removal by the Developer at any time with er without cause. Any wacancies from time to time existing shall be filled by appointment of the Developer. The Developer may, at its sole option, at any time hereafter, relinquish to the Association the power to appoint and remove one or more members of the Committee.

B. Association

Shall mean the Silver Lakes property owners Association, Inc., a not-for-profit corporation, the membership and power of which are more fully described in paragraph 9 of this Declaration.

C. Lot

Shall mean any numbered parcel of residential real estate described by one of the plats of the Development, which is recorded in the office of the Recorder of Hamilton County, Indiana.

#### D. Approvals

Approvals, determinations, permissions, or consents required herein shall be deemed given if they are given in writing signed, with respect to the Developer by a partner or the Association by the president or a vice-president thereof, and with respect to the committee, by two members thereof.

E. Owner

Shall mean a person, partnership, trustor corporation who has or is acquiring any right, tills or interest, legal or equitable in and to a lot, but excluding those persons having interest merely as security of the performance of an ebligation.

2

8909390

فأرز ويقعدهم

II - CHARACTER OF THE DEVELOPMENT :

# A. General

C

0

C

. C.

Every lot in the development, unless it is otherwise designated by the developer in the plat, is a residential lot and shall be used exclusively for single-family residential gurganese, gravited, humana, unan the Developer may recard a sales office in each section of the Developart may recard be present of the section of the Developart of the Developer has sold all lots in such section. No structure shall be erected, placed or permitted to remain upon any of said lots except a single-family dwelling house and such outbuildings as are usually accessory to a single-family cwelling house. All tracts of land located within the Development which have not been designated by numbering as residential building lots in the recorded plats shall be used in a maner consistent with the zoning and use designated in the plan filed by the Developer. However, the Developer reserves unto itself the right to change the character of such designated use at any time in the future by applying to the Westfield Indiana, plan Commission and its staff for modifications of the plan, and, where necessary, to apply to any other necessary governmental body for such "commodate the Developer's planned use.

A. S. A.

# B. Residential use of Accessory outbuilding

No accessory outbuildings shall be erected on any of the lots prior to the erection thereon of a single-family dwelling house, and in no event shall any such accessory outbuilding or any tomogram structure which may be constructed upon a lot under these restrictions ever be used as a residence or dwelling house or place for human occupancy.

C. Occupancy

Residential use of partially completed dwelling House is prohibited. No dwelling house constructed on any lot chall be occupied or used for residential purposes or human habitation until it shall have been substantially completed. The determination of whether the house shall have been substantially completed shall be made by the committee and such decision shall be binding on all parties.

3

III - RESTRICTIONS CONCERNING SIZE, PLACEMENT, AND

などのないないであることであっ

ن المنظر الحراب

MAINTENANCE OF DWELLING HOUSES AND OTHER STRUCTURES :

A. HIMINON LIVING SPACE AREA

۱. ۲. . . .

T. SINGLE STORT HOUSE

C

С.

1

-----

The minimum square footage area of living space for a single story house shall be eighteen hundred (1800) S.F. A two car attached garage or larger shall be required. The garage area shall not be included in the living area total square footage.

2. WILTI-LEVEL HOUSE

The minimum square footage area for a multi-level type house shall be twenty-one hundred (2100) S.F. A two car attached garage or larger shall be required. The garage or porch area shall not be included in the living area total square footage.

B. RESIDENTIAL SET-BACK REQUIREMENT

1. GENERAL

Unless otherwise provided in these Restrictions or on the recorded plat, no dwelling house or above grade structure shall be constructed or placed on any lot except as provided berein.

2. FRONT SET-BACKS

A AND MAN AND A AND A AND A

Unless otherwise provided in these Restrictions or on the recorded plat, all dwelling houses or above grade structures shall be constructed or placed on lots in the Development so as to comply with the set-back lines, as established in plats of the various sections of the Development.

8907390

二十年に見

Sec.

#### 3. SIDE YARDS

 $\odot$ 

e h

Ċ

4

The side yard setback lines shall not be less than twelve (12) feet from either side line on the lot.

#### 4. RELR TARDS

The rear yard set-back line shall be at least thirty (30) feet from the rear lot line, but if the lot abuts on the drainage detention area or essenant (as designated on the recorded glat of Silver lakes section 1), the committee may detention that the location of the rear set-back line atjacent to the drainage intention area or essenant shall be otherwise.

#### C. FENCES AND MAILBOXES

No fence shall be erected nearer to the front lot line than the front house line unless the same shall be a shrub, growth or hedge, not to exceed four (4) feet is height or fifteem (15) feet in length. All fences shall be no more than four (4) feet in height if the fence is within twenty (20) feet of any side or rear lot line. Ho fence, wall, hedge, tree or shrub planting which obstructs sight lines and elevations between three (3) and twelve (12) feet above the street shall be placed or permitted to remain on any corner lot within the triangular area formed by the street right-of-way lines and a line connecting points forty (40) feet from the intersection of said street lines or in the case of a rounded property corner, from the intersection of the street right-of-way lines extended. The same sight line limitations shall apply to any lot within ten (10) feet of the intersection of a street right-of-way line with the edge of the driveway or alley line. No driveway shall be located within seventy-five (75) feet of the intersection of two street lines. In order to preserve the natural quality and aesthetic appearances of the existing geographic areas within the Development, any mailbox must be approved by the committee as to size, location, height and composition before it may be installed

#### D. USE OF LAND

The use of all lots shall be in accordance with the Town of Westfield, Indiana, comprehensive zoning Ordinance, as revised December 31,1985, and any amendments thereto.

2909390

# E. EXTERIOR CONSTRUCTION

1

÷

C

c

All dwelling foundations shall be of structural concrete blocks or cast in place concrete. The front elevation of single story dwellings shall have a brick exterior finish not less than  $30 \pm 00$  the total surface area. The front elevation of Multi story dwellings shall have a brick exterior fielsh not less than the first story of the dwelling. The exterior finish of every building constructed or placed on any lot in the Development shall be of material other than tar paper, rollbrick siding, or any other similar material. All dwelling houses shall have a driveway and the same shall be paved with asphalt or concrete. A sidewalk no less than three (3) feet in width shall be required across that portion of a lot which is considered the frontage. Installations of the sidewalka shall be the responsibility of the Home coner.

#### F. HEATING PLANTS

Every house in the Development must contain a total electric heating plant installed in compliance with the required codes and capable of providing adequate heat for year-round human habitation of the house.

# G. : LEGENCE IN CONSTRUCTION

Every building whose construction or placement on any lot in the Development is begun shall be completed within six (6) months after the beginning of such construction or placement. No improvement which has been partially or totally destroyed by fire or otherwise, shall be allowed to remain in such state for more than three (3) months from the time of such destruction or damage. All lot owners other than the Developer shall begin construction on a dwelling within twelve (12) months after purchase of lot from Developer.

# H. PROBIBITION OF USED STRUCTURES

All structures constructed or placed on any lot in the Development shall be constructed with substantially all new materials, and no used structures shall be relocated or placed on any such lot.

6

8909390

and service to the service

# I. HAINTENANCE OF LOTS AND IMPROVEMENTS

ĩ 0

Ç,

The owner of any lot in the Bevelopment shall at s22 times maintain the lot and any improvements situated thereon in such a manner as to prevent the lots or improvements from becoming unsightly; end, specifically, such unser shalls

(1) Now the lot at such times as be reasonably required in order to prevent the unsightly growth of vegetation and noxious weeds.

- (2) Remove all debris or rubbish.
- (3) Prevent the existence of any other condition that reasonably tends to detract from or diminish the aesthetic appearance of the Development.
- (4) Out down and remove dead trees. (5) Keep the exterior of all improvements in such state of repair or maintenance as to avoid their becoming unsightly.

#### J. ASSOCIATION'S RECHT TO PERFORM CERTLEN MAINTENLECE.

In the event that the owner of any lot in the Development shall fail to maintain his lot and any improvements situated thereon in accordance with the provisions of these Restrictions, the association shall have the right, by and through its agents or employees or contractors, to enter upon said lot and repair, mow, clean or perform such other acts as may be reasonably necessary to make such lot and improvements conform to the requirements of these Restrictions. The cost thereofr to the Association shall be added to and become a part of the ansual charge to which said lot is subject, and may be collected in any manner in which such annual charge may be collected in any manner in which such annual energe may be collected. Heither the Association nor any of its agents, employees, or contractors shall be liable for any damage which may result from any maintenance work performed hereunder.

#### K. YARD LIGHTS

Each owner of a lot in the Development, other than the Developer, shall install a yard light at the time a house is constructed upon the lot. The type of light and the location of the light on the lot must be approved by the committee. Each light must be controlled by an electric eye so that it. will be lighted from dusk to dawn.

8909390

# IV - PROVISIONS RESPECTING DISPOSAL OF SAMITARY WASTE :

The second

č,

8909390

A. CONSTRUCTION OF SEWAGE LINES

S. . . .

All sanitary swage lines on the lots shall be designed and constructed in accordance with the provisions and requirements of the Hamilton County Board of Health. No storm water (Subsurface or surface) shall be discharged into sanitary severs. Copies of all permits, plans, and designs relating to the construction of a sanitary sever service line shall be submitted in duplicate to the committee at the time of the submittee of all other plans or documents required to obtain from the committee a permit to build on a lot.

#### V - CENERAL PROMIBITIONS :

÷

#### A. TH GENERAL

O

O

G

C

. ان No noxious or offenzive activities shall be permitted on any lot in the Development, nor shall anything be done on any of said lots that shall become or be an unreasonable annoyance or muisance to any owner of another lot in the Development.

1.

1

.E

B. SUGHS

We signs or advertisements except "For sale" signs shall be displayed on any lot or structure in the Development without the prior written approval of the committee.

# C. ANIMALS

No aminals shall be kept or maintained on any lot in the Development except the usual household pets, and, in such case such household pets shall be reasonably confined as as not to become a nuisance.

#### D. VERICLE PARKING

No trucks, campers, trailers, boats, or similar vehicles shall be parked on any street in the Development. No such vehicle shall be parked on a lot in view from any street in the Development for more than a 48-hour period.

E. GARBAGE AND OTHER REFUSE

No owner of a lot shall burn or permit the burning out of doors of garbage or other refuse, nor shall any such owner accumulate or permit the accumulation out of doors of such refuse on his lot except as may be permitted in subparagraph F below. All houses built in the Development shall be equipped with a garbage disposal unit.

9

8909390

\$ . i.

ų

# F. TRASH RECEPTACLES

E

c C

C

Every outdoor receptable for ashes, trash, rubbish or garbage shall be installed underground or shall be so placed and kept as not to be visible from any street within the Development at any time, except at the time when refuse collections are being made.

G. NODEL BONES

No owner of any lot shall build or permit the building upon a lot of any dwelling house that is to be ustif as a model home or exhibit house without permission from 'J's 's"eloper.

H. TEMPORARY SRUCTURES

No temporary house, trailer, tent, garage or other outbuilding shall be placed or erected on any lot nor shall any overnight camping be permitted on any lot.

#### I. DITCHES AND SWALES

Drainage swales (ditches) along dedicated roadways, the right-of-way, or on dedicated drainage easements, are not to be altered, dug out, filled in, tilled, or otherwise changed without the written permission of the town Engineer of Westfield, Indiana. Froperty owners must maintain these swales as sodded grassways, or other non-eroding surfaces. Water from roofs of parking areas may be contained on the property long enough so that said drainage swales or ditches will not be damaged by such water. Driveways may be constructed over these swales or ditches only when appropriate sized culverts or other approved structures have been permitted by the town Engineer of Westfield, Indiana.

Calverts must be protected especially at the ends by bead walls or metal end sections, and, if damaged enough to retard the water flow, must be replace

Any property owner altering, changing, or damaging tiese drainage swales or ditches will be held responsible for such action and will be given ten (10) days notice by registered mail to repair said damage, after which time, if no action is taken the town will cause said repairs to be accomplished, and the bill for such repairs will be sent to the affected property owners for immediate payment.

8909390

de la

# J. UTILITIT SERVICES

C

C C

é

C

Easement for installation and maintenance of utilities and drainage facilities are reserved as about on the recorded plat or plats. No utility services shall be installed under finished streets except by jacking, drilling, or boring.

Sec. Sec.

8909390

• •

1.14

K. WELLS AND SEPTIC TANKS

So water wells shall be drilled on any of the lots nor shall any septic tanks be installed on any of the lots in the Development, without the approval of the committee and the Hamilton county Department of Health.

L. SUBDIVISION OF INDIVIDUAL LOTS

No lot shall be subdivided into parcels for additional residential purposes.

M. INGRESS AND EGRESS ONTO EAST STREET

No ingress or egress (pedestrian or vehicular) shall be permitted onto East Street from lots 11, 12, 13, 14, 15, 17, 24, 25, 37, and 38 as described on the recorded plat or plats.

Πī

# VI - SILVER LAKES COMMITTEE :

# A. POWER OF THE CONNITTE

4

0

0

: je O

್ರೆ ರಿ

C

-

مر ونو الم المجارفة المحالية

(1) We dwelling, building structure or improvement of any type or wind shall be constructed or placed on any lot in the Development without the prior approval of the committee. Such approval shall be obtained only after written application has been make to the committee by the owner of the lot. Such written application shall be in the manner and form grassrinks from time to time by the committee, and shall be succepted by two (2) complete sets of plans and specification for any such proposed construction or improvement. Such plans shall include plot plans showing the location of all improvements existing upon the lot and the location of the improvements as it relates to the existing street elevation. Such plans and specification shall show elevation of the proposed improvements as it relates to the existing street elevation. Such plans and specification shall show elevation of the color and composition of all exterior materials proposed to be used and any proposed landscaping, together with any other material or information which the committee may require. All plans and drawings required to be submitted to the committee shall be drawn to a scale of  $1/4^{m} \times 1^{n}$ , or to such other scale as the committee may require. There shall also be submitted, where applicable, any permits or reports required under these restrictions.

施設大学ない

Cantor as Sec.

ŝ

(2) POWER OF DISAPPROVAL. The committee may refuse to grant permission to construct, place or make the requested improvement; when;

(a) The plans, specifications, drawings or other material submitted are the selectives is a second and a second and a big produced therefore an an in the second or show a restriction of the second so as in the second or show a restriction of the second so and the second of show a restriction of the second so and the second of show a restriction of the second so and the second so and the second so a second so and the second so and the second so and the second so a second so a second so and the second so a second so a

#### (b) The design of color scheme of a proposed improvement, is not in a second state of a proposed improvement, is not in a second state of a second state of

(a) The proposed improvement, or any part thereof, would in the opinion of the committee be contrary to the interests, welfare or rights of all or any of the other owners of lots.

(3) POWER TO GRANT VARIANCES. The committee may allow reasonable variances or adjustments of these restrictions where literal application would result in unnecessary hardship, but any such variance or adjustment shall be granted in conformity with the general intent and purposes of

12

8909390

11 . 11 . 11 .

Same Barris Lation -

these restrictions, and so variance or adjustment shall be granted which is materially detrimental or injurious to othe lots in the Development.

÷

いたななないない

i.

1

1

の時代で

0

0

8909390

#### B. DUTIES OF THE COMMITTE

The committee shall approve or disapprove proposed improvements within thirty (30) days after all required information shall have been submitted to it. One copy of all submitted material shall be retained by the committee for its permanent files. All notification to applicants shall be in writing, and in the event that such notification is one of disapproval, it shall specify the reason or reasons.

# C. LIABILITY OF COMMITTE

Meither the committee nor any agent thereof, nor the Association, shall be responsible in any way for any defect in any plan, specification or other material submitted to it, nor for any defect in any work done according thereto.

#### D. INSPECTION

The committee may inspect work being performed with its permission to assure compliance with these restrictions and applicable regulations.

13

なったかが、「「

VII - RULES GOVERNING BUILDING ON SEVERAL CONTIGUENTS LOTS

いました日本大京の第二方ない

8909390

5.47 E

HAVING ONE OWNER :

0

 $\sim$ 

0

Whenever two or more contiguous lois in the Development shall be cuused by the same person, and such owner shall desire to use two of more of said lats as a site i'r a single dualling house, he shall apply in writing to the committee for permission to so use the lots. If permission for such a use shall be granted, the lots constituting the site for the purpose of applying these restrictions to the lots, so long as the lots remain improved with one single dwelling house.

14

المتركد والم

11.1

VIII - SILVER LAKES PROPERTY OWNERS' ASSOCIATION, INC.

Second Second

2

12/12/11/1

35

8909390

20

1

81

11.2

1

A. GENERAL

o

ø

<u>(</u>)

Ĵ,

(1) There has been or will be created, under the laws of the state of Indiana, a not-for-profit corporation to be known as the Silver Lakes property curves' Association, Dec. which is referred to as the Association."

(2) Lot Owners who are engaged in the business of constructing houses may apply to the committee for a determination that they own a lot or lots not for their own use but resale. If the committee determines that such is the purpose for which the lot or lots are held, the owner shall not become a member of the Association and shall not be required to pay the annual charge. The determination shall terminate upon the first to occur of (a) revocation by the committee, (b) sale of the lot or (c) occupancy of a residence upon the lot.

B. PURPOSE OF THE ASSOCIATION

(1) The general purpose of the Association is to care for, maintain, and provide necessary liability insurance protection of the drainage detention and easement area located on portions of lots of Silver Lakes Phase one, and Phase two of the west section and such other easement areas that the corporation may become responsible for.

(2) Additional purposes of the Association are to provide a means for the promulgation and enforcement of regulations necessary to govern the use of such parcels as may be the responsibility of the Association as well as the responsibility for enforcement of powers delegated to the Association herein or in the Articles of Incorporation.

.....

15

.

# C. PURPOSE OF ASSESSMENTS

The charges or assessments levied by the Association shall be used for the purpose of promoting the bealth, safety and weifare of the summers of the Association, and, in particular, for the care and maintenance and the provision for necessary insurance protection of the drainage detention and easement areas located in the Silver Lakes" west section and such other easement areas that the corporation may become responsible for, as well as the enforcement of the powers and the Articles of Incorporation.

#### D. NEXEEPSKIP

네 이 이

> Every owner of a lot subject to assessment, except as herein provided to the contrary, shall be entitled and required to be a member of the Association. If title to a lot is held by more than one person, each of such persons shall be a member. In owner of more than one lot shall be entitled to, and there shall be required, one membership for each such lot. Each such membership shall be appurtenant to the lot upon which it is based and shall transfer automatically by voluntary or involuntary conveyance of the title of that lot. Except as herein otherwise expressly provided, a person or entity other than an owner or Developer may be a member of the Association, and membership in the Association may not be transferred except in connection with the transfer of title

# E. TRANSFER

A membership is the Association shall not be transferred, pledged or allemated in any way, except upon the transfer of the recorded title of a lot and then only to such transferee, by assignment, intestate succession, testamentary disposition, foreclosure of mortgag: of record, or other legal process. It shall be the responsibility of each owner, upon becoming entitled to membership, t' so notify the Association in writing, and until so not fied, the association may continue to carry the name of the former owner as a membe, in its sole discretion. Any attempt to make a prohibited transfer is wold and will not be reflected upon the books and records of the Association. If the owner of any lot should fail or refume to transfer the membership registered in his mame to the uponsfere of title of such lot, the hooks of the Association and issue a new membership to the transfer of the Association and issue a new membership to the transferor

16

8909390

1.

G. SUSPENSION OF PRIVILEGES OF MEMBERSHIP

Notwith-standing any other provision contained zereis, the Board of Directors of the Association shall have the right to suspend the voting rights, if any, and the right to use the facilities of the Association of any concert

(1) for any period which any of the Association's charge owed by the owner shall remain unpaid.

(11) during the period of any continuing violation of the restrictive covenants for the Development, after the existence of the violation shall have been declared by the board of Directors of the Association.

(111) during the period of any violation of the Articles of Incorporation, By-laws or regulations of the Association.

E. Personal obligations.

Ô

د در در می

> The developer, for each lot owned by it in the Development, hereby covenants and agrees, and each owner of a lot by acceptance of a deed or other conveyance therefor, whether or bot it shall be so expressed therein, shall be and is deemed to covenant and agree to pay to the Association.

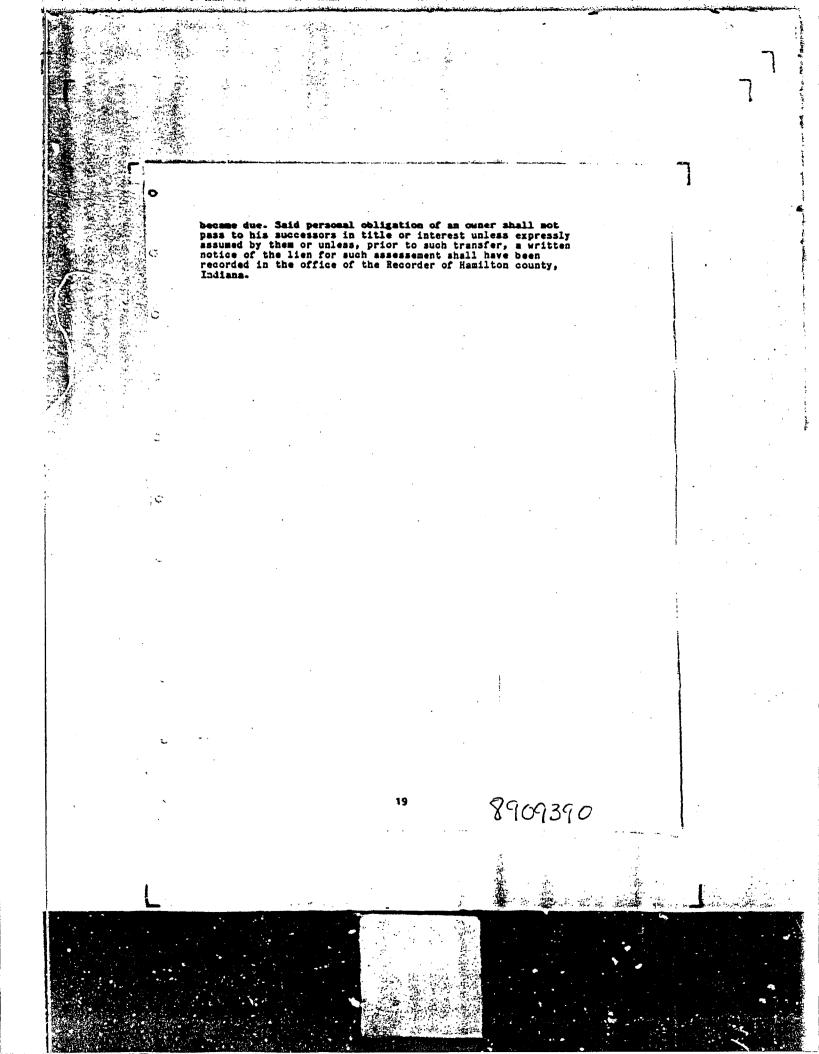
> (1) annual assessement or charge for the payment or provision of all expenses of administration of the Association and all other expenses incurred or to be incurred by the Association in connection with the performance by the Association of its duties, obligation and responsibilities under this Declaration, which expenses may include, but shall not be limited to, the expenses may include, but shall not be limited to, the expenses and costs of harard and limbility insurance and the care and maintenance of the drainage detention and easement areas for which the Association is responsible, and an adequate reserve fund for the care and maintenance of those areas and any other property that must be the responsebility of the Association.

(2) such assessment to be established and collected as bereinafter provided. Any assessments authorized herein, together with interest, costs, and reasonable attorneys' fees, shall be a continuing lien from the first day of June on annual assessments against the lot assessed. Such assessment shall be due and payable in adlance upon the purchase of a lot in the Development; provided, however, if a lot is purchased after the June assessment date, then the Association may pro-rate the assessment until the next June. Each assessment, together with interest, costs and reasonable attorneys fees, shall also be the personal obligation of the person who was the owner of such lot the date said assessment

18

8909390

 $\mathbf{A}_{i}$ 



# IX - ASSESSMENTS :

i e

C

# A. Purpose of Assessment

The assessments levied by the Association shall be used to care for and maintain, and provide liability insurance for , those drained and detention essence areas and for persent of any other costs and expenses incurred by the Association in connection with the performance of its duties, obligations and responsibilities hereunder. An adequate reserve fund shall be maintained for working cupital and for periodic maintenance.

#### B. Annual Assessments

Except as set forth herein , until June 1, 1989, the maximum annual assessment shall be Fifty Four Dollars (\$ 54.00 ) per lot for each lot upon which a living unit has been constructed. Payment of annual assessments shall be in advance upon conveyance of a lot to an owner.

- From and after June 1,1989, the maximum annual assessment may be increased each year not more than ten percent (10 \$) above the maximum assessment permitted for the previous year, on a cumulative basis without a vote of the membership.
- 2. From and after June 1,1989, the maximum annual assessment may be increased more than ten percent (10 \$) above the maximum assessment permitted for the previous year by a vote of two-thirds (2/3 ) of each class of Nembers who are voting in person or by proxy at a meeting called for this purpose.
- 3. The Board of Directors may establish the annual assessment at any amount not in excess of the maximum permitted hereby.

## C. Special Assessments .

In addition to the annual assessment authorized above, the "Association may levy, im an assessment year, a special assessment applicable to that year only for the purpose of defraying, in whole or in part, (1) the cost of any construction, reconstruction, repair or replacement of a detention area or easement, provided that any such assessment

20

shall have the assent of not less than two-thirds (2, 3) of the total votes of the Members who are voting in person or by proxy at a meeting duly called for this purpose.

the product of the subscriptions

# D. Notice and quorum

Written Lotice of any meeting of Members called for the purpose of taking any action authorized under section 3.2. and C hereof, shall be sent to all Members not less than ten (15) days nor more than sixty (50) days in advance of the meeting. At the opening of such meeting, the presence in geroup or by proxy of Members extitled to cast sixty percent (ed \$) of the total votes of the dealership scall constitute a quorum. If the required is not present, another meeting may be called subject to the same notice requirement, and the required quorum at any subsequent meeting shall be one-half (1/2) of the required quorum at the preceding meeting. No such subsequently held meeting shall be hold more than sixty (50) days following the preceding meeting.

#### E. Commencement of Initial Annual Assessment

The annual assessment herein provided for shall commence for all lots subject to this Declaration on the first day of the month following the month of recording of the instrument by which such lots became a part of the Development. The first annual assessment shall be adjusted according to the number of months remaining in the calendar year for which such assessment is imposed.

# F. Commencement of Annual Assessment

By March 1 of each year the Board shall fix the amount of annual assessment against each lot for the following calender year and shall send written notice thereof to each owner. The due date for payment of the annual assessment shall be June 1. At the time the Board fixes the amount of the annual assessment, it shall adopt a budget for the following calendar year and cause a copy of such budget in reasonable detail to be made available to each owner.

## G. Proof of payment

- FOR written centre of an owner or morriginee, at any time and for a reasonable charge, the Association shall furnish a written certificate signed by an officer of the Association

21

setting forth whether there are any then unpaid annual or special assessments levied against such owner's or mortgagee's lot. Such certificate shall be conclusive evidence of payment of any annual or special assessment not stated therein as unpaid .

#### H. Nonpayment of Assessments

Any assessment which are not paid when due shall be deemed delinquent. if an assessment is not paid within thirty (30) days after the cellsquery date, it shall bear interest from the delinquency date at the rate of theline percent (12%) ger amount and shall become a continuing liem in favor of the Association on the lot against which associated and the improvements thereon and the Association may bring an action at law or in equity against the person personally obligated to pay the same , including interests , costs and reasonable attorneys' fees for any such action , which shall be added to the amount of such assessment and included in any judgment rendered in such action , and the Association may also enforce and forsclose any liem it has or which may exist for its penefit .

#### I. Recording and Enforcement of lieus

To evidence a lien for sums assessed pursuant to this Setticle, the discription may prepare a written mattice of lien setting forth the amount of the assessment, the date due, the smooth remaining unpaid, the name of the owner of the lot, the name of the person personall obligated to pay the same and a description of the lot. Such a motice shall be signed by at different of the issociation and it or a number of the Recorder of Hamilton County, Indiana. No notice of lien shall be recorded until there is a delinquency in payment of the assessment for thirty (30) days. Upon such a delinquency for thirty (30) days, the issociation shall proceed promptly to enforce the lien or, in its insertion, to use the person paramally limble to pay the lien for the relinquency. Such lien shall be enforced by action in any foreclisher in Indiana. In any such foreclosure, the Person personally obligated to pay the lien shall be required to pay all costs of foreclosure including reasonable attorneys' fees. All such costs and expenses shall be secured

by the lien being foreclosed. The person personally obligated to pay the lien shall also be required to pay to the Association any assessments upgings the lot which shall become due during the period of foreclosure. The historistics shall have the right and power to bid at the foreclosure sale

22

or other legal sale and to acquire, hold, convey, lease, rent, encumber, use or otherwise deal with the foreclosed interest in the lot as the owner thereof.

The Association shall, upon written request, report to any mortgagee of a lot any assessments remaining unpaid for longer than thirty (32) days after the same shall have become due, provided, however, that such mortgagee first shall have furnished to the Association written notice of the mortgage under which it claims and its notice address.

J. Subordination of lien

с**э** 

The lien of the assessments provided for herein shall be subordinate to the lien of any first mortgage ("First Mortgage" ) and to tax liens for special assessments in favor of any taxing and assessing unit of government. Sale or anatafar if any life shall not affect the invariant to cortgage foreclosure or readies provided in a first cortgage, or any proceeding in life. Thereif, shall enting is the life of bond sale or transfer. No such sale or transfer shall relieve a lot from liability for any assessments thereafter becoming payable or first hereif or shall relieve the person personally obligated to pay the same from personal liability for assessments payable prior to such sale or transfer or acquisitor. Any delinquent assessments the lien for which is extinguished by reason of this provision may be reallocated and assessed to all lot as a compon expense.

#### K. Limitations on Assessments Gwed by Developer

Notwithstanding anything to the contrary contained herein , Reveloper shall be folighted to pay , is any and lots means by it from time to time, only ten percent (10.5) of the assessments (whether regular annual assessments or special assessments ) payable hereunder by context (other than Developer) of lots, and all such lots owned by Developer shall be subject to a lien hereunder only for amounts determined under this section K.

L. Initial Working C. pital and Start-up Fund

At the closing of the initial sale of each lot by Developer to an owner other than Developer (or an Owner set forth under 8.A 2), whether or not the lot is then improved with a living unit, the purchaser of such lot shall pay to the Association

23

8-10-1390

AT ABAINST EQUAL TO the ADAIN' ASSESSMENT Applicable to the lot purchased, which amount shall be held and used by the Association as a working capital fund and start-up fund for the initial year of operation of the Association, to enable the Association to have cash available to meet unforeseen expenditures, or to acquire additional equipment or services deemed necessary or desirable by the board. The Developer shall pay the Association the required contribution to the Association's working capital fund and start-up fund for all of such lots then owned by it which remain unsold, which amount Developer shall then be entitled to recover directly from the subsequent purchaser of such unsold luce, and such 'Ay the same to Developer for Developer's cap account in lieu is making payment thereof up the Association.

24

3959390

[]

 $, \mathbb{C}$ 

X - REMEDIES

......

C

ſ

1

A. In General

The Association or any part to whose benefit these Restrictions invice, including the Developer, may proceed at Low dr in equily to prevent the obsurbance of our inhustion of any violation of these Restrictions, but beiner the Developer nor the Association shall be liable for damages of any kind to any person for failing either to abide by, enforce or carry out any of these Restrictions.

Construction of the second second

#### B. Delay or Failure to Enforce

No delay or failure on the part of any apprieved party to invoke any available remedy with respect to violation of any one or more of these restrictions shall be held to be a waiver by that party (or an estoppel of that party) to assert any right available to him upon the occurrence, recurrence or continuation of such violations of these Restrictions.

#### XI - EFFECT OF BECOMING AN OWNER

The Owner of any lot subject to these Restrictions, by acceptance of a deed conveying title thereto, or execution of a contract for the purchase thereof from the Developer or a subsequent owner of such lot, shall accept such deed and execute such contract subject to each and every Restriction and agreement herein contained. By acceptance of such deed or execution of such contract, the owner acknowledges the power of the Developer and of the Association with respect to these Restrictions, and also, for themselves, their heirs, personal representative, successors and assigns, such Owners covenant and agree and consent to and with the Developer, the historition and the affected by these Restrictions to keep, observe, comply with and perform such Restrictions and agreements.

25

1.0.2.2

# MII - TITLES

> The underlined fitles preceding the various paragraphs and aubgeragraphs of the Restrictions are for convenience of reference only, and none of them shall be used as an aid to the construction of any provision of the Restrictions. Wherever and whenever applicable, the singular form of any word shall be taken to mean or apply to the plural, and the masculine form shall be taken to mean or apply to the feminine or to the neuter i

# XIII - DURATION

The foregoing devenints and restrictions are to rin with the land and shall be binding on all parties and all persons claiming under them until January 1, 2016, at which time said devenints and restrictions shall be automatically estimated for successive periods of ten (12) years, miless starget in whole or in part by vote of those persons who are then the current of sixty-six percent (25 %) of the lots.

#### XIV - SEVERABILITY

Every one of the Restrictions is hereby declared to be independent of, and severable from, the rest of the Restrictions and of and from every other one of the Restrictions, and of and from every contination of the Restrictions. Therefore, if any of the Restrictions shall be held to be invalid or to be unenforceable, or to lack the quality of running with the land, that holding shall be without effect upon the validity, enforceability or "running" quality of any other one of the Restrictions .

26

EXHBIT " A "

# LAND DESCRIPTION

I, THE UNDERSIGNED, HEREBY CERTIFY THAT THE WITHIN PLAT IS A REPRESENTATION OF THE LANDS SURVEYED, SUBDIVIDED AND PLATTED UNDER MY DIRECT SUPERVISION AND CONTROL AND THAT IT IN TRUE AND CORRECT TO THE BEST OF MY KNOWLEDGE AND BELLER.

PART OF THE SOUTHWEST QUARTER OF SECTION 31, TOWNSHIP 19 NORTH, RANGE 4 EAST, IN HAMILTON COUNTY, INDIANA BEING MORE PARTICULARLY DESCRIBED AS FOLLOWS:

BEGINNING AT THE 5/8" REBAP MARKING THE NORTHWEST CORNER OF THE EAST HALF OF SAID SOUTHWEST QUARTER SECTION; THENCE SOUTH @ DEGREES 21 MINUTES @ SECONDS WEST (ASSUMED BEARING) ALONG THE WEST LINE OF SAID HALF QUARTER SECTH N A DISTANCE

ALONG THE VEST LINE OF SAID HALF QUARTER SECTION A DISTANCE OF 159.78 FEET; THENCE NORTH % DEGREES & MINUTES 00 SECONDS EAST A DISTANCE OF \$40.01 FEET; THENCE NORTH & DEGREES 00 MINUTES 00 SECONDS EAST A DISTANCE OF 150.00 FEET; THENCE NORTH 90 DEGREES & MINUTES 20 SECONDS EAST A D.STANCE OF MAN FILT; THENCE NORTH 00 DEGREES & MINUTES 30 SECONDS EAST A DISTANCE OF 199.93 FEET; THENCE NORTH 65 DEGREES 34 MINUTES 33 SECONDS WEST A DISTANCE OF 142.79 FEET; THENCE NORTH 4 DEGREES 21 MINUTES 27 SECONDS EAST A DISTANCE OF 21.76 FEET; THENCE NORTH 05 DEGREES 38 MINUTES 33 SECONDS WEST A DISTANCE OF 175.68 FEET; THENCE SOUTH 90 DEGREES 00 MINUTES 00 SECONDS WEST A DISTANCE OF 167.64 FEET; THENCE NORTH 00 DEGREES 00 MINUTES 00 SECONDS EAST A DISTANCE OF 20.00 FEET; THENCE SOUTH 50 DEGREES 00 LEINUTES 00 SECONDS WEST A DISTANCE OF 401.39 FEET; THENCE NORTH 07 DEGREES 38 MINUTES 23 SECONDS EAST A DISTANCE OF 459.59 FEET; THENCE NORTH 76 DEGREES 03 MINUTES 57 SECONDS EAST A DISTANCE OF 103.03 FEET; THENCE NORTH 00 DEGREES 00 MINUTES 00 SECONDS THENCE NORTH 76 DEGREES 03 MINUTES 57 SECONDS EAST A DISTANCE OF 103.03 FEET, THENCE NORTH 00 DEGREES 00 MINUTES 00 SECONDS EAST A DISTANCE OF 144.33 FEET; THENCE NORTH 90 DEGREES 00 MINUTES 00 SECONDS EAST A FISTANCE OF 23.26 FEET; THENCE NORTH 00 DEGREES 00 MINUTES 00 SECONDS EAST A DISTANCE OF 200.35 FEET TO THE NORTH LINE OF SAID SOUTHWEST QUARTER SECTION; THENCE FOUND IN DEGREES 00 MINUTES 10 SOUTHWEST QUARTER SECTION; THENCE SOUTH 89 DEGREES 50 MINUTES 52 SECONDS WEST ALONG THE SAID NORTH LINE A DISTANCE OF 574.44 FEET TO THE BEGINNING POINT, CONTAINING 23.934 ACRES, MORE OR LESS.

THIS SUBDIVISION CONSISTS OF 48 LOTS, I THROUGH 48 TOGETHER WITH STREETS AND EASEMENTS AS SHOWN HEREON.

THE SIZE OF LOTS AND WIDTHS OF STREETS AND EASEMENTS ARE SHOWN IN FIGURES DENOTING FEET AND DECIMAL PARTS THEREOF

2・2 OF DAY SIGNATURE THIS WITNESS MY <u>, , 2</u> 1988. GIA 0 ATE NO. EDWARD D. GIACOLETTI .0560 REGISTERED LAND SURVEYOR 0 INDIANA - #50560 27 3969376

COMMISSION CERTIFICATE -

¢

UNDER AUTHORITY PROVIDED BY IC 18-7-5, ENACTED BY THE GENERAL ASSEMBLY OF THE STATE OF INDIANA, AND ALL ACTS AMENDATORY THERETG, AND AN ORDINANCE ACOPTED BY THE TOWN BOARD OF TRUSTEES OF THE TOWN OF WESTFIELD AS FOLLOWS:

APPROVED BY THE WESTFIELD-WASHINGTON TOWNSHIP PLAN COMMISSION AT A MEETING HELD 2 19

WESTFIELD-WASHINGTON TOWNSHIP PLAN COMMISSION

PRESIDENT

SECRETARY L DET 25

THIS JUBDIVISION SHALL BE KNOWN AND DESIGNATED AS SILVER LAKES, SECTION 1, A SUBDIVISION IN HAMILTON COUNTY, INDIANA. ALL STREETS SHOWN AND NOT HEREFORE DEDICATED, ARE HEREBY DEDICATED TO THE POBLIC. COPPERHEAD CORPORATION, AS A CORPORATE SATITY AND WITH RIGHTS AS " CONTRACT PORCHASER "

SCHAT'E. EMERICH, PRESIDENT BY :

SONNY R. EMERICH, AS " TRUSTEE " OF RAYMOND C. EMERICH Revocable trust; sonny R. Emerich as " personal Representative " of the estate of raymond C. Emerich; sonny emerich as " contract purchaser "

BY : SONNY R. EMERICH

WITNESS OUR HANDS AND SEAL THIS 19 TH DAY OF SEPTEMBER, 1988

STATE OF INDIANA) COUNTY OF HAMILTON)

Ċ

BEFORE HE THE UNDERSIGNED NOTARY PUBLIC IN AND THE COUNTY AND STATE, PERSONALLY APPEARED SONNY EMERICH, TRUSTEE OF RAYMOND EMERICH TRUST, WHO ACKNOWLEDGED THE EXECUTIONOF THE FORGOING INSTRUMENT AS HIS VOLUNTARY ACT AND DEED, FOR THE "URPOSES HEREIN EXPRESSED.

WITNESS MY HAND AND SEAL THIS 19 TH DAY OF SEPTEMBER, 1988.

MY COMMISSION EXPIRES NOTARY PUBLIC đ. Compile

COUNTY OF RESIDENCE : HAMILTON

PROTECTIVE COVENANTS, CONDITIONS, AND RESTRICTIONS EFFECTING THE USE AND ENJOTNENT OF THE PROPERTY ARE CONTAINED IN THIS DOCUMENT ENTITELED SILVER LAKES RESTRICTIVE COVENEANTS AND RECORDED AS INSTRUMENT NO. IN THE OFFICE OF THE RECORDER OF HAMILTON COUNTY, INDIANA.

29

510

Sharon K. Cherry, Recorder, Hamilton County. IN

8909390

1989

This Instrument Recorand ...